Southampton to London Pipeline Project

Volume 6

Environmental Statement (Volume C)

Chapter 9: Figures


Application Document: 6.3

Planning Inspectorate Reference Number: EN070005

APFP Regulation No. 5(2)(a)

Revision No. 1.0

May 2019



Southampton to London Pipeline Project Environmental Statement

Figures: Chapter 9

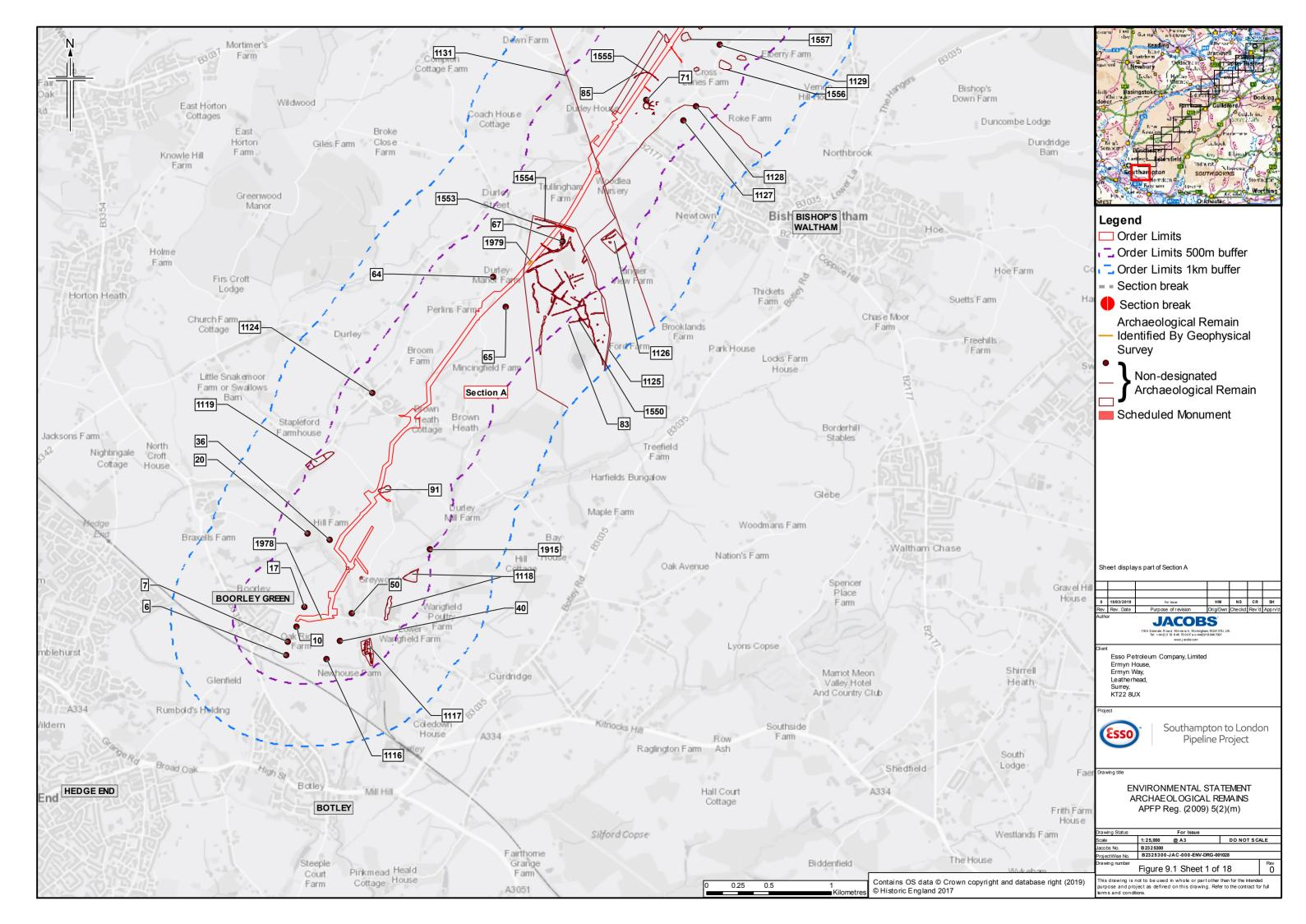
Contents

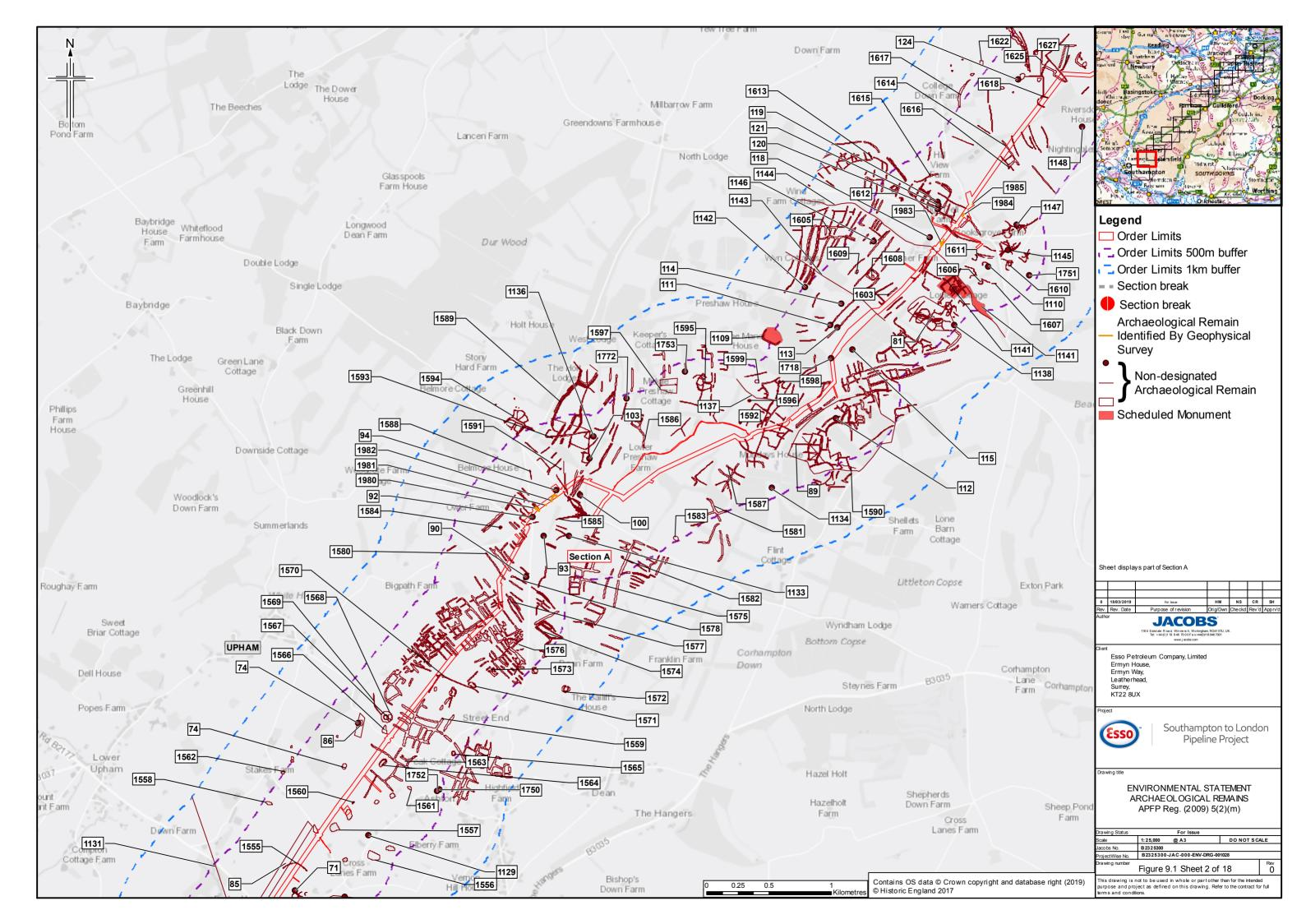
Figure 9.1: Archaeological Remains (18 Sheets)

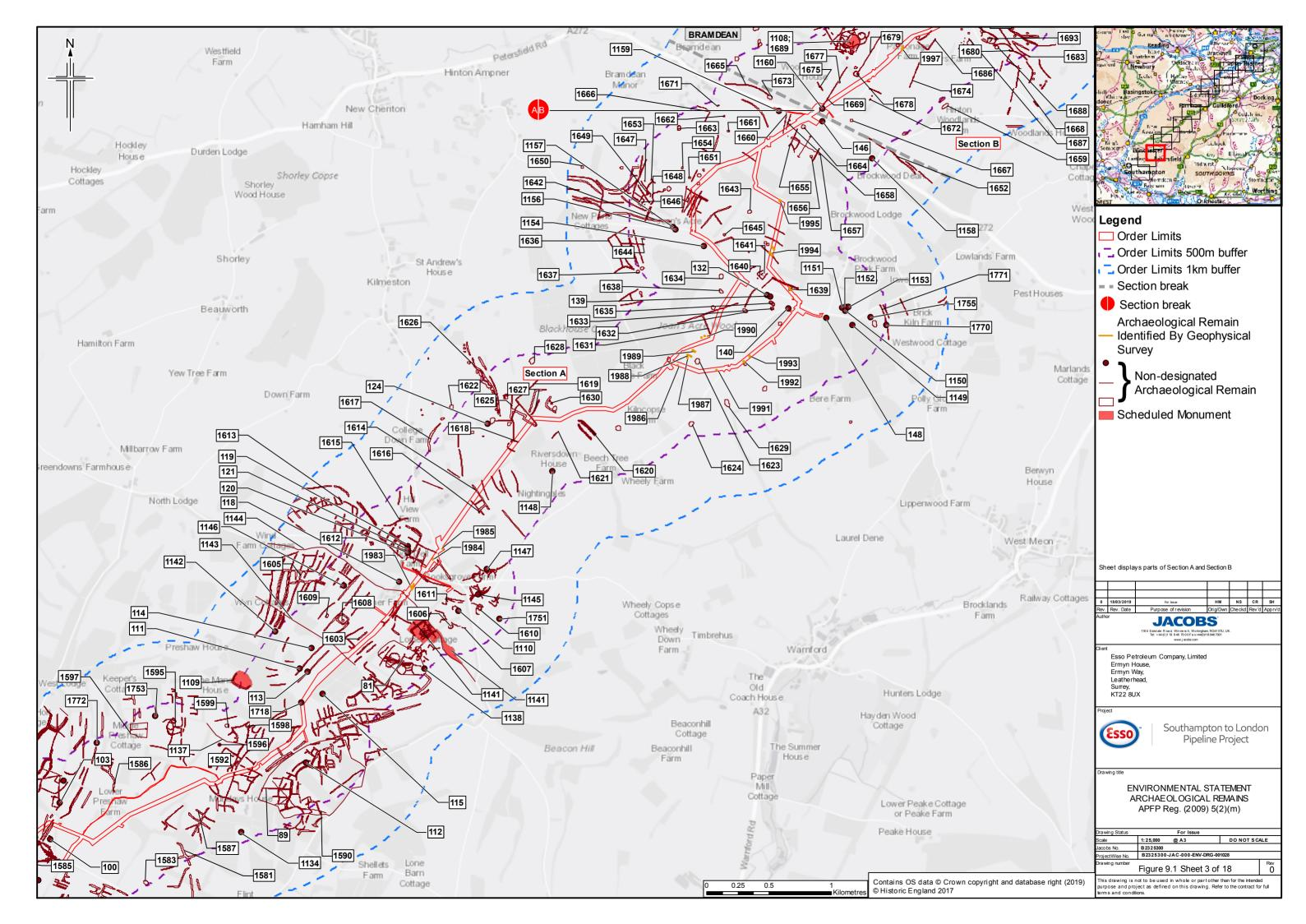
Figure 9.2: Historic Buildings (26 Sheets)

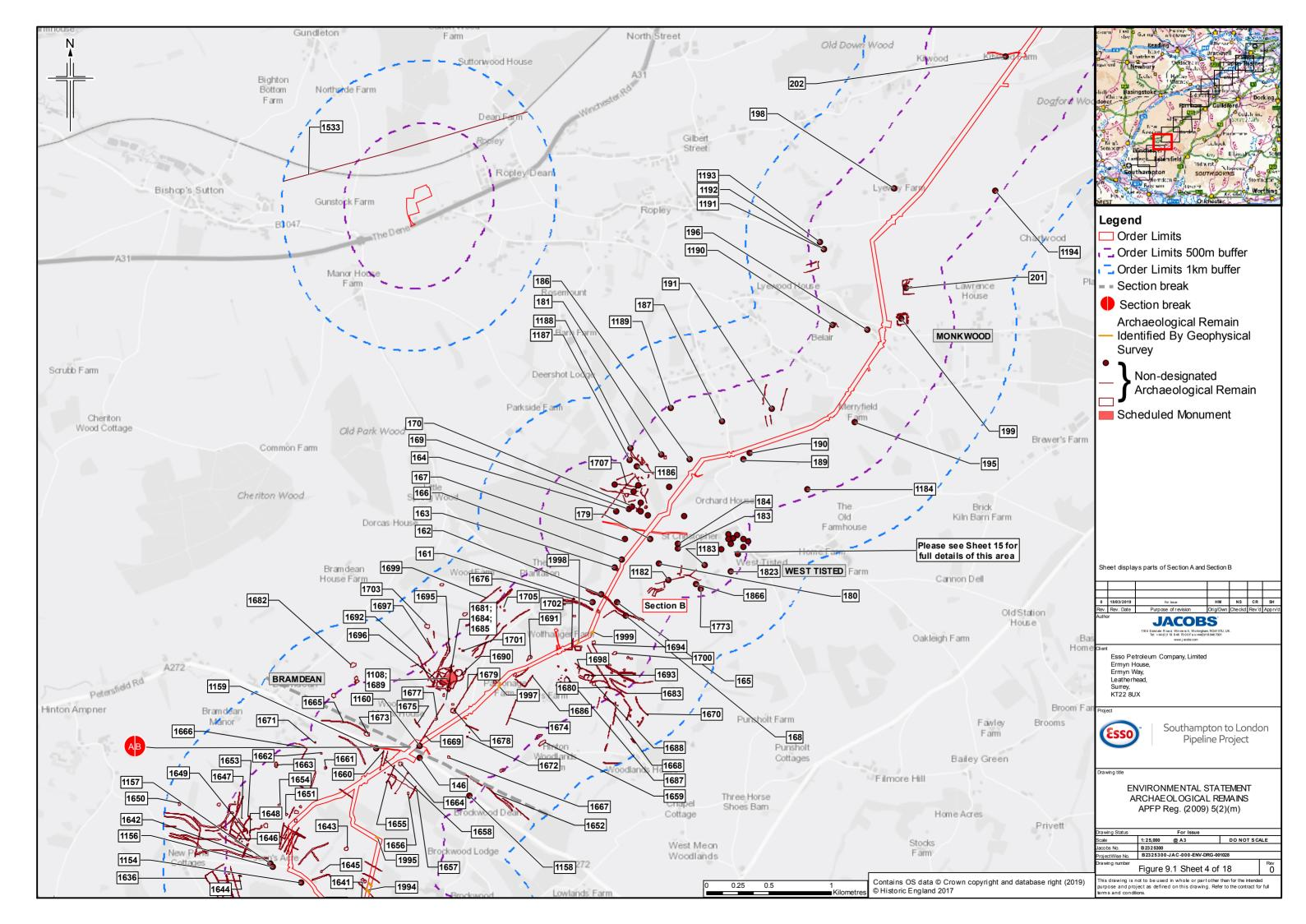
Figure 9.3: Historic Landscapes (15 Sheets)

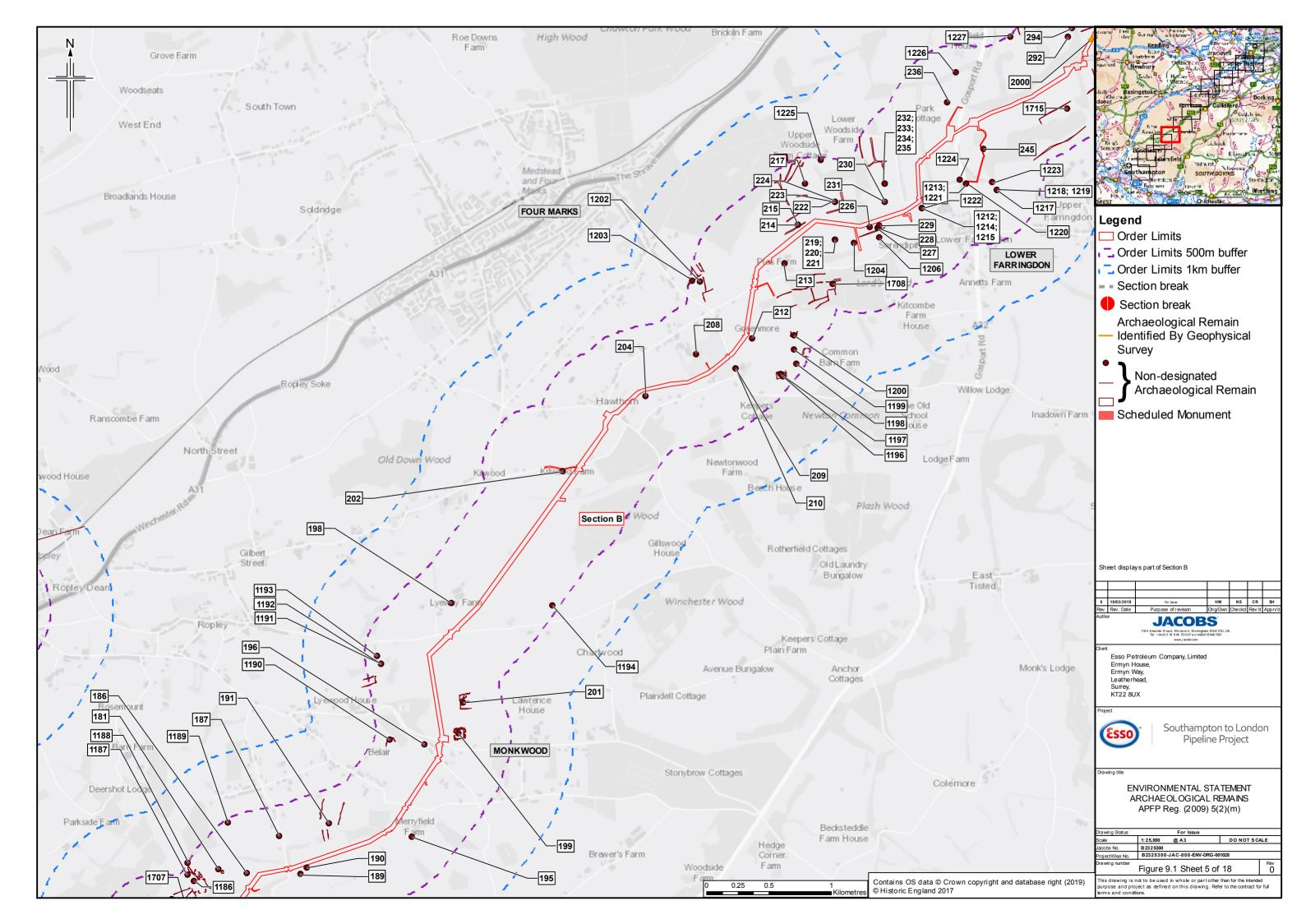


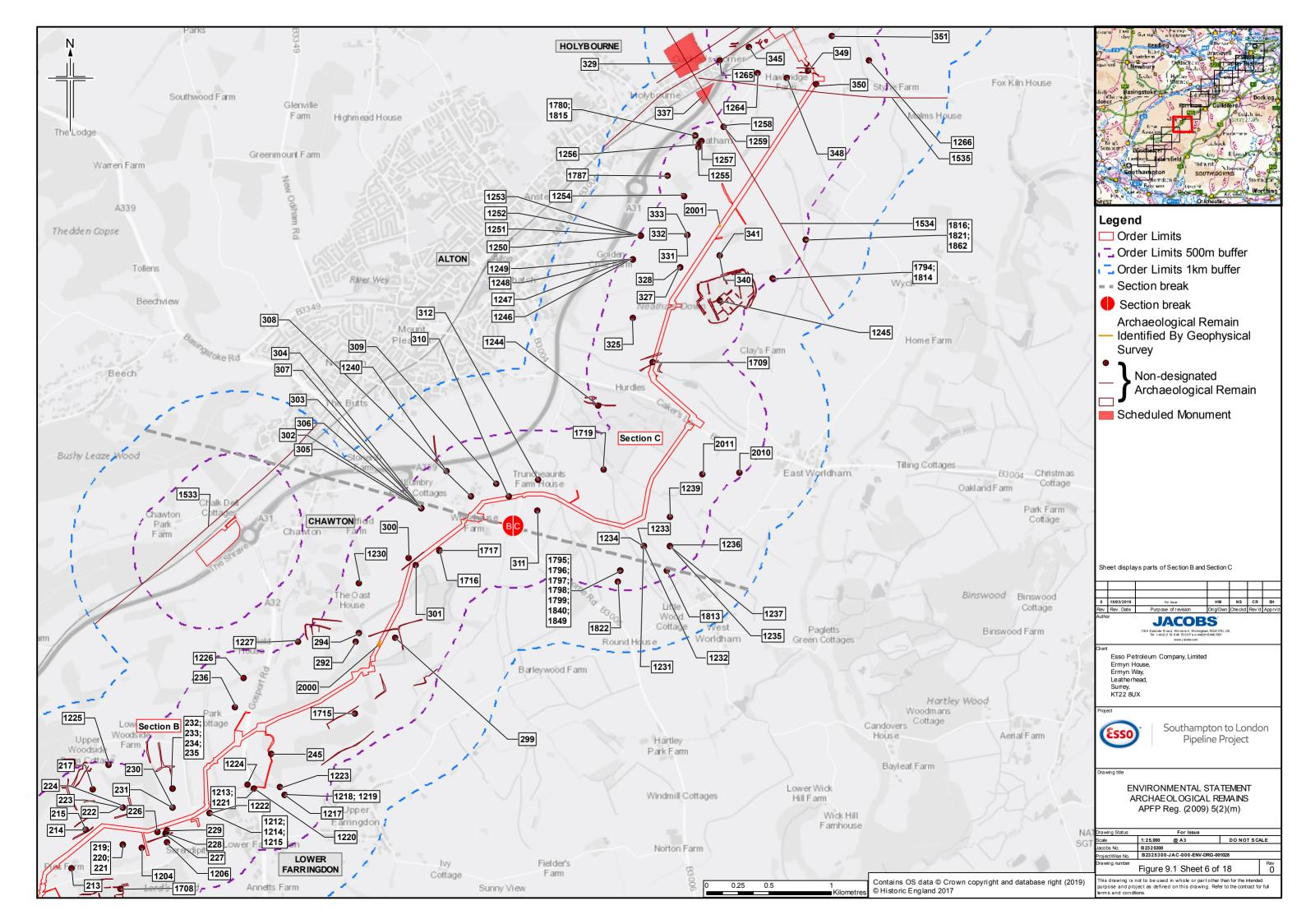


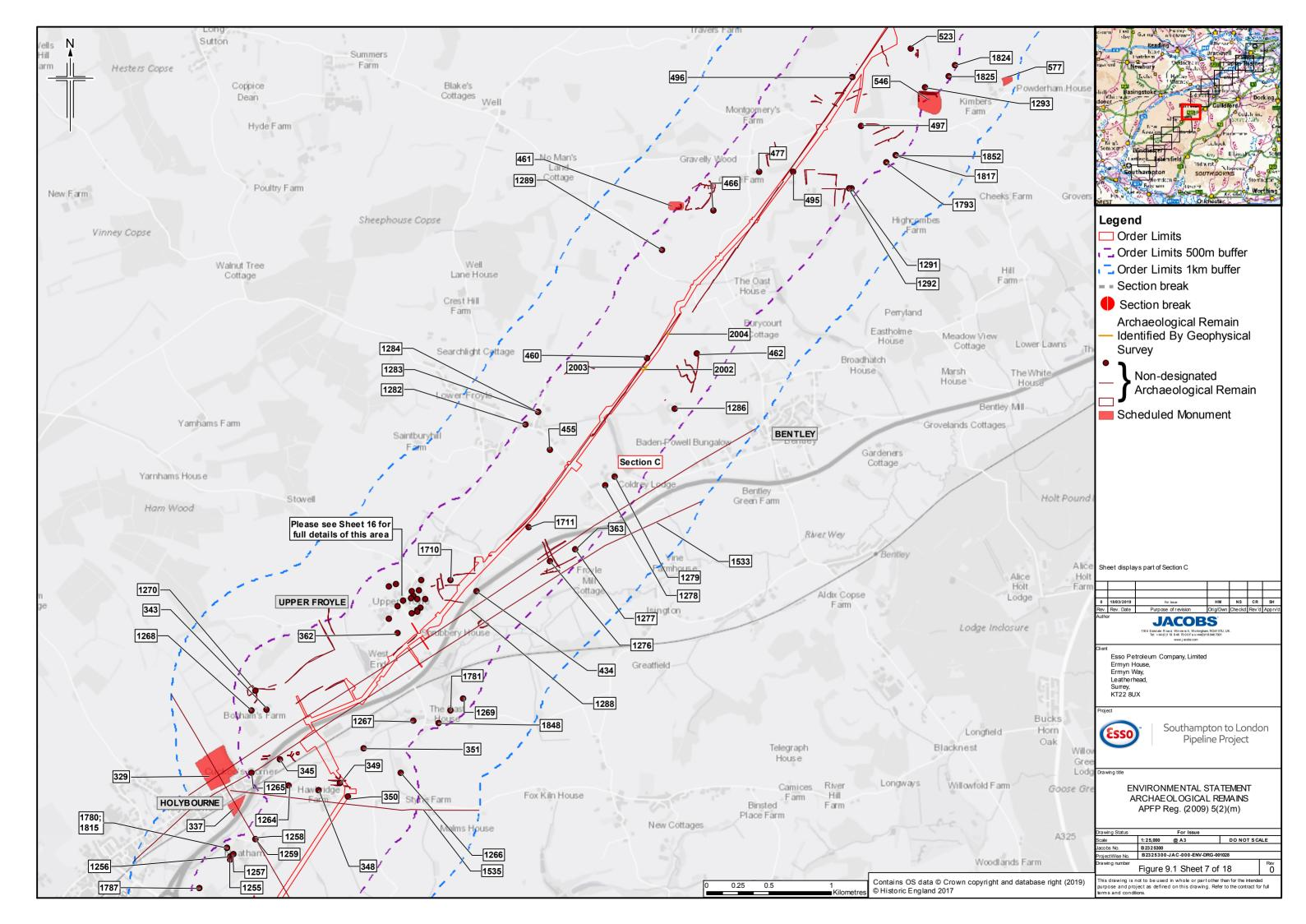


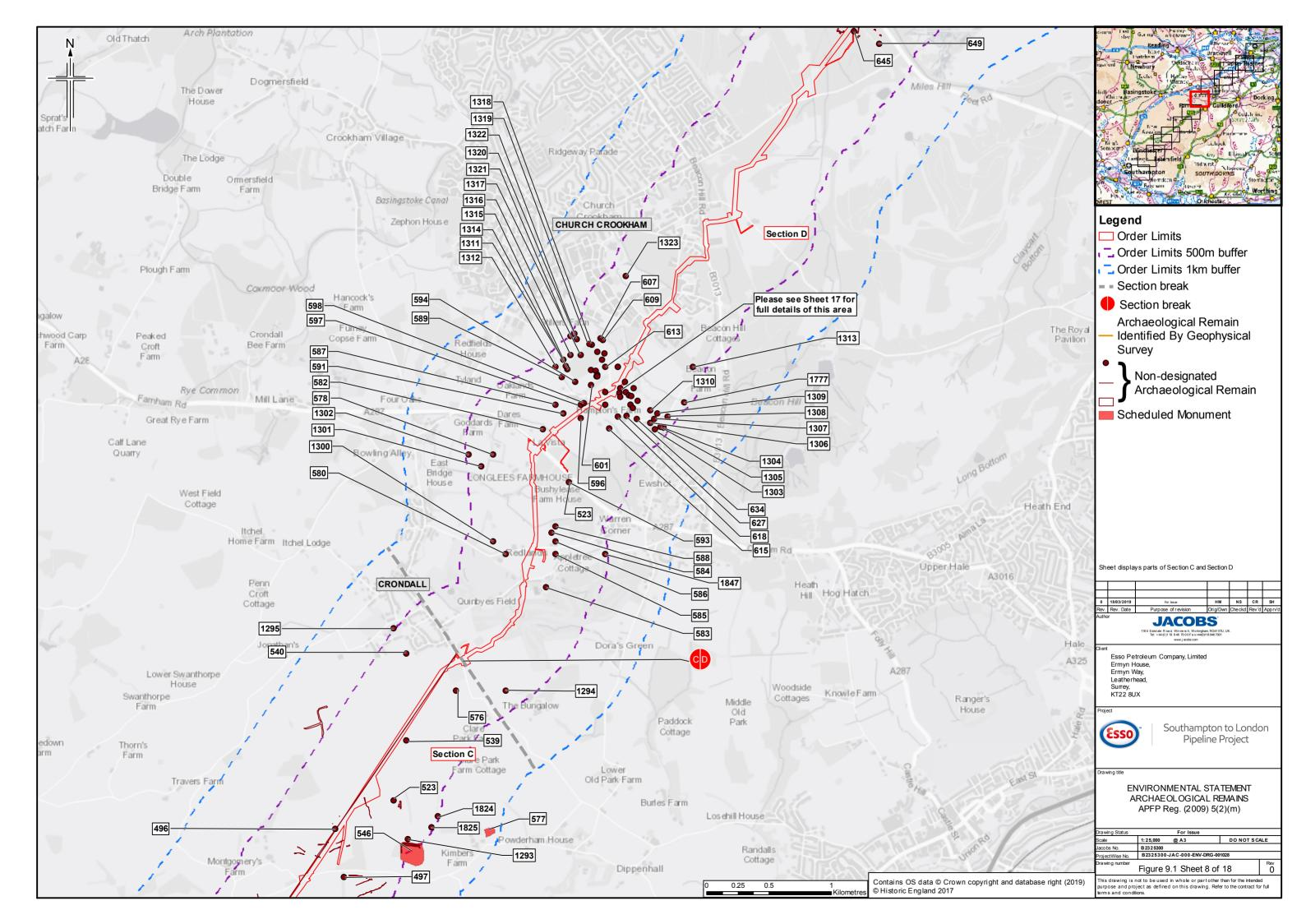


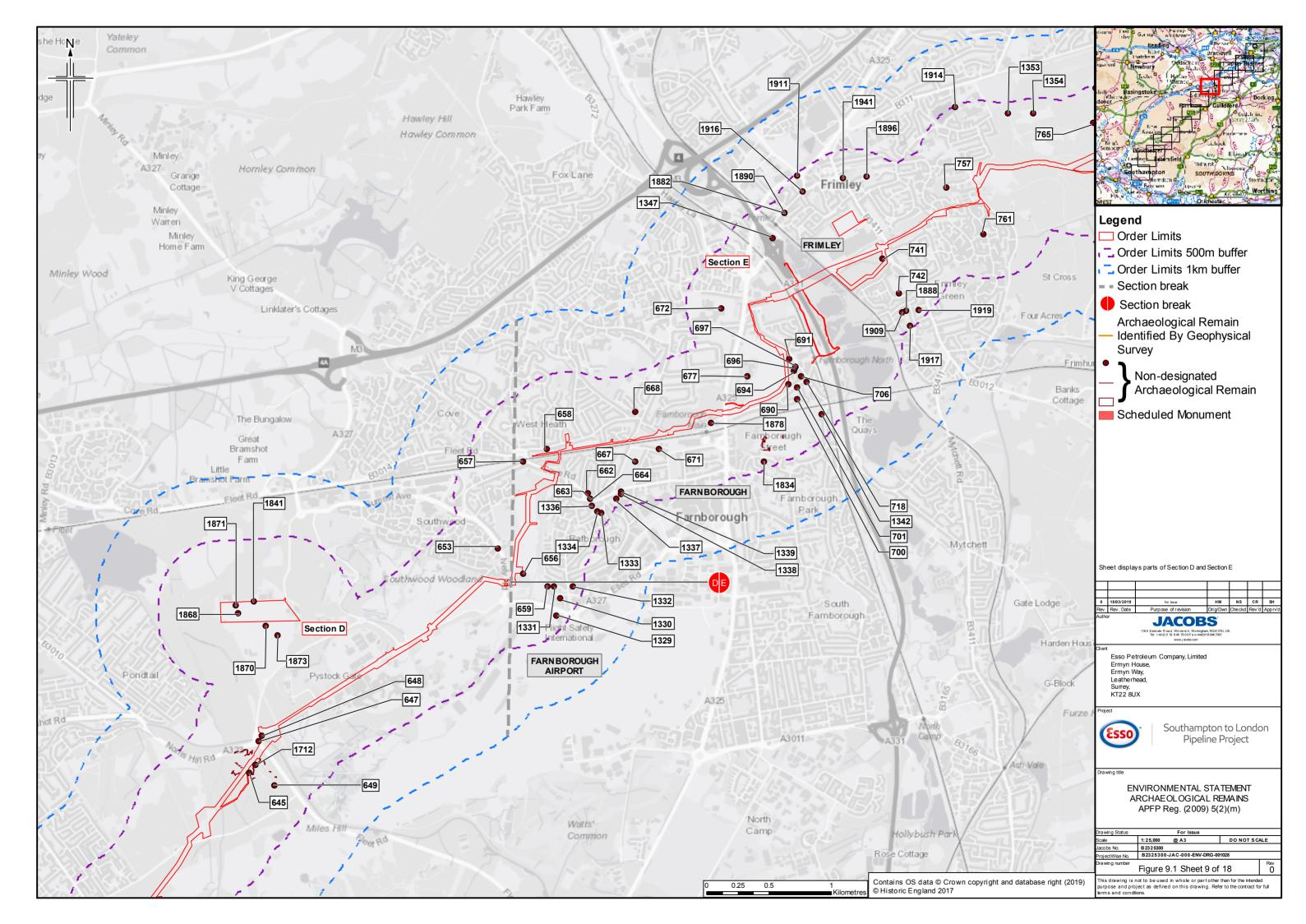


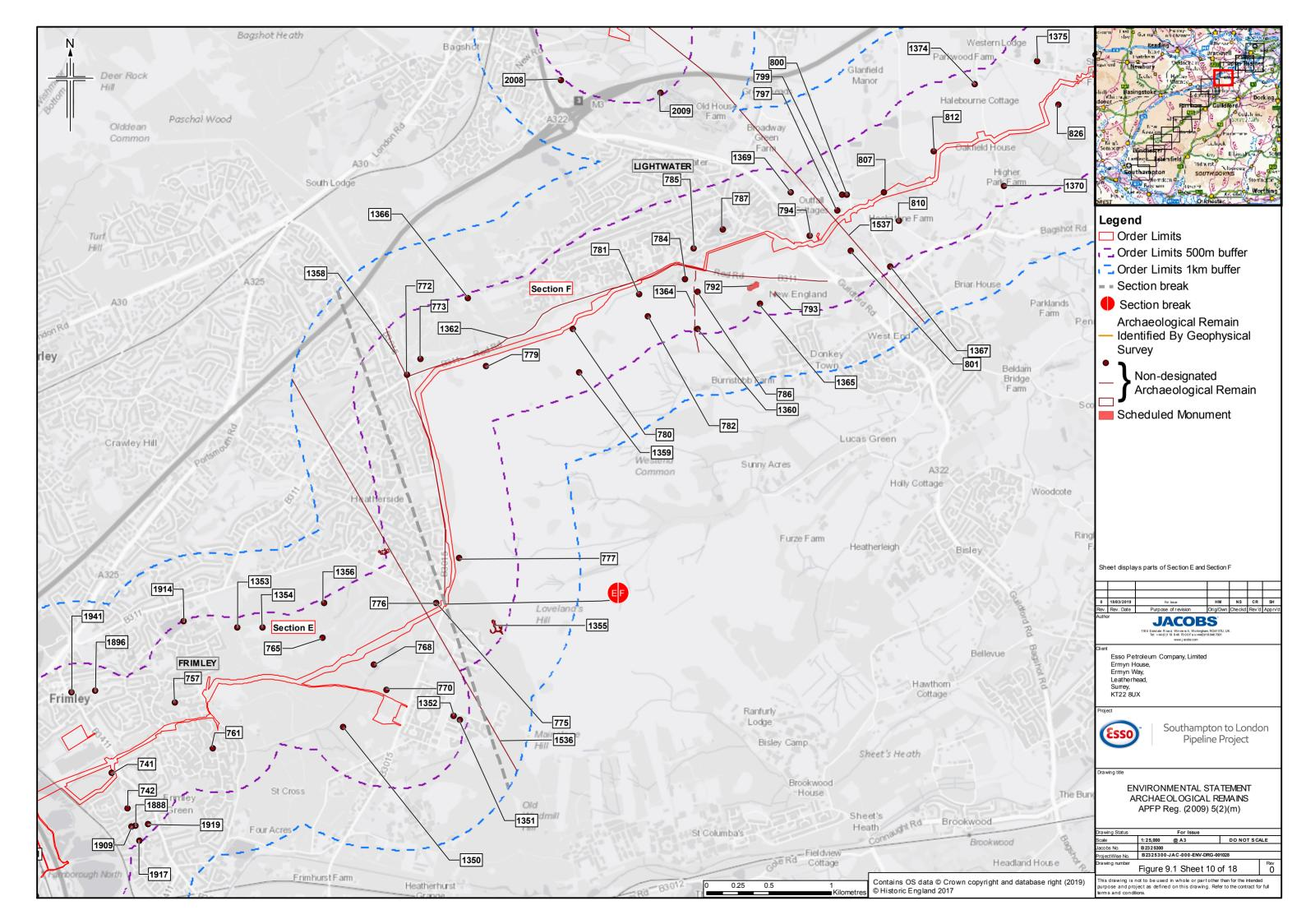


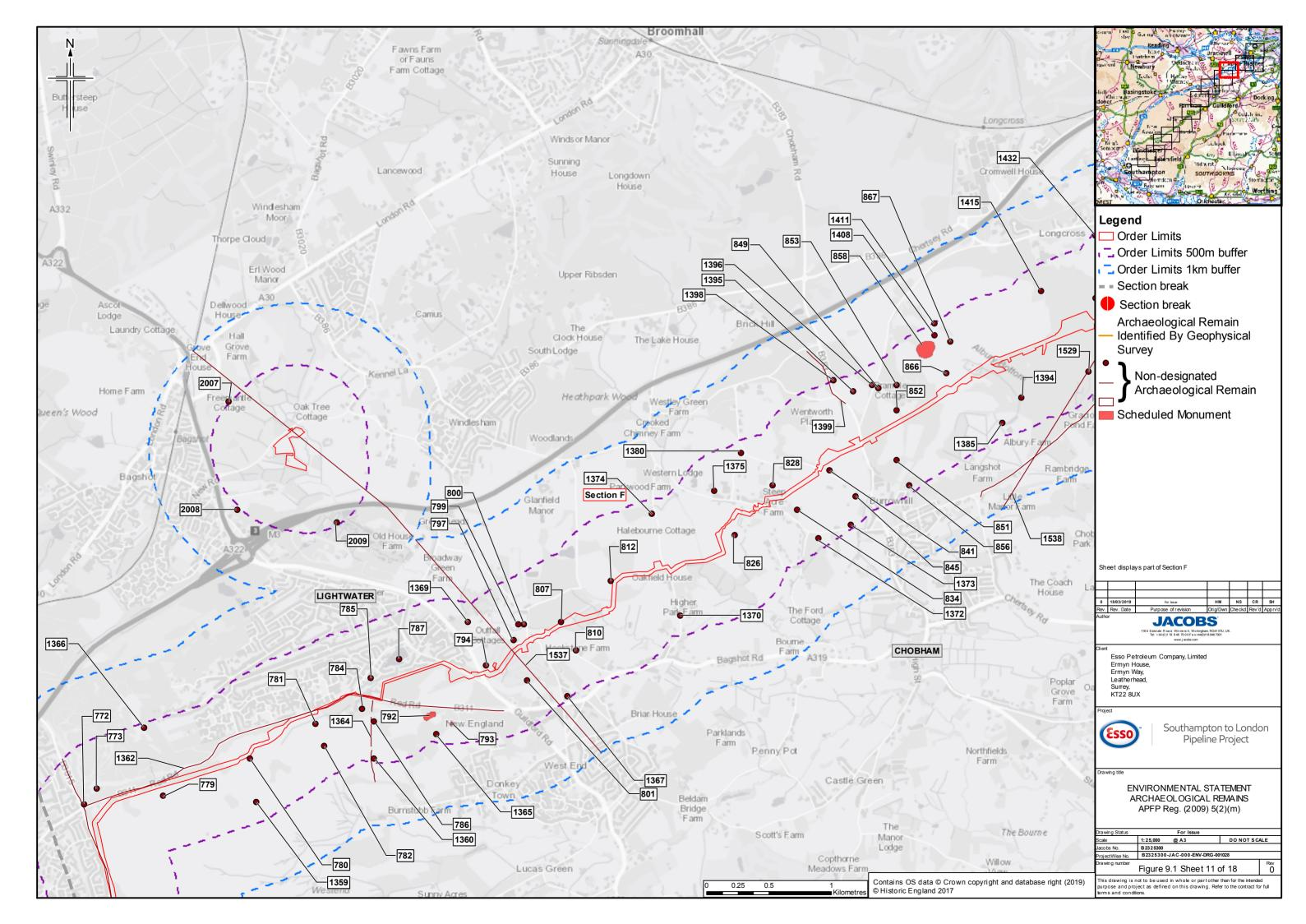


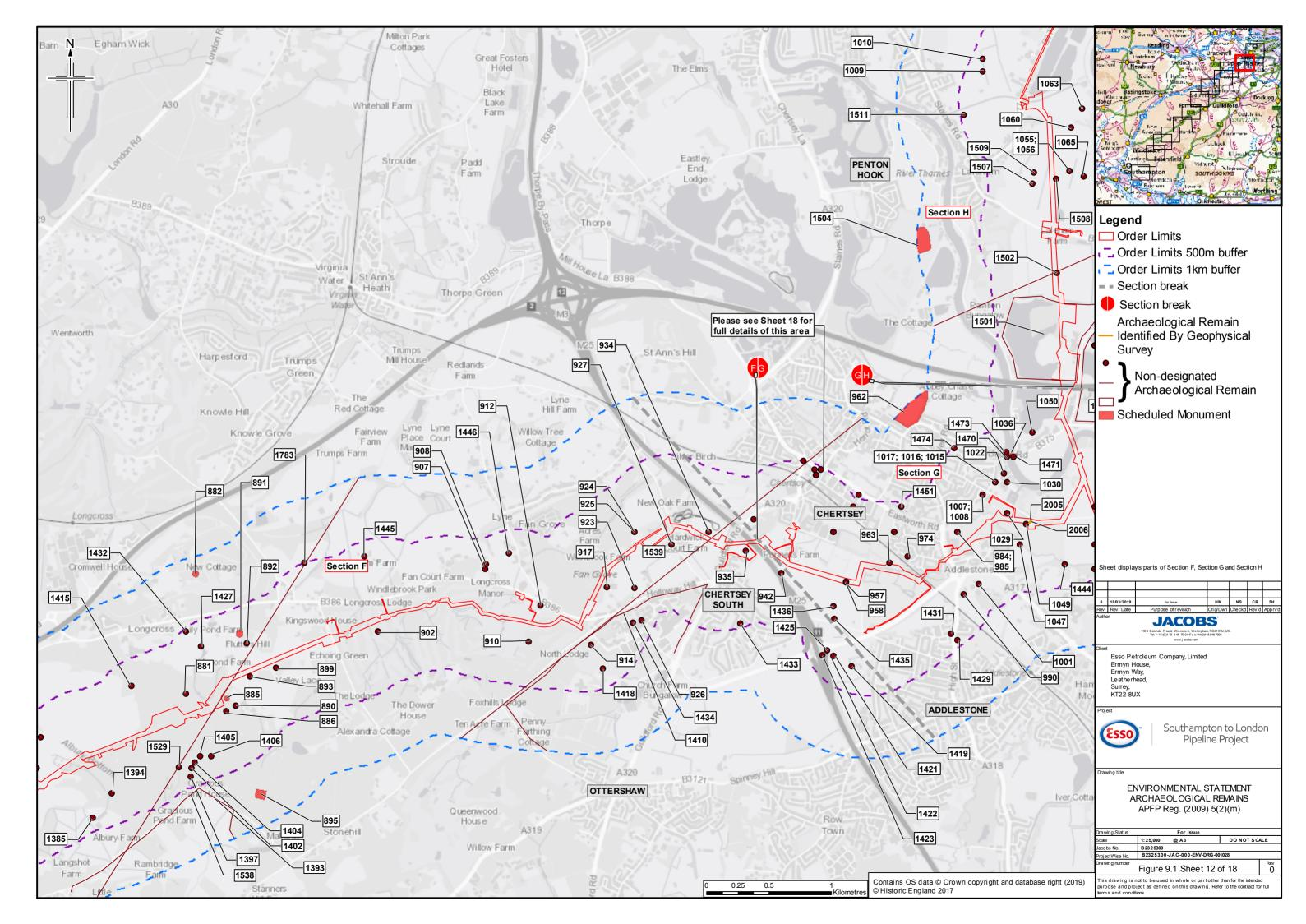


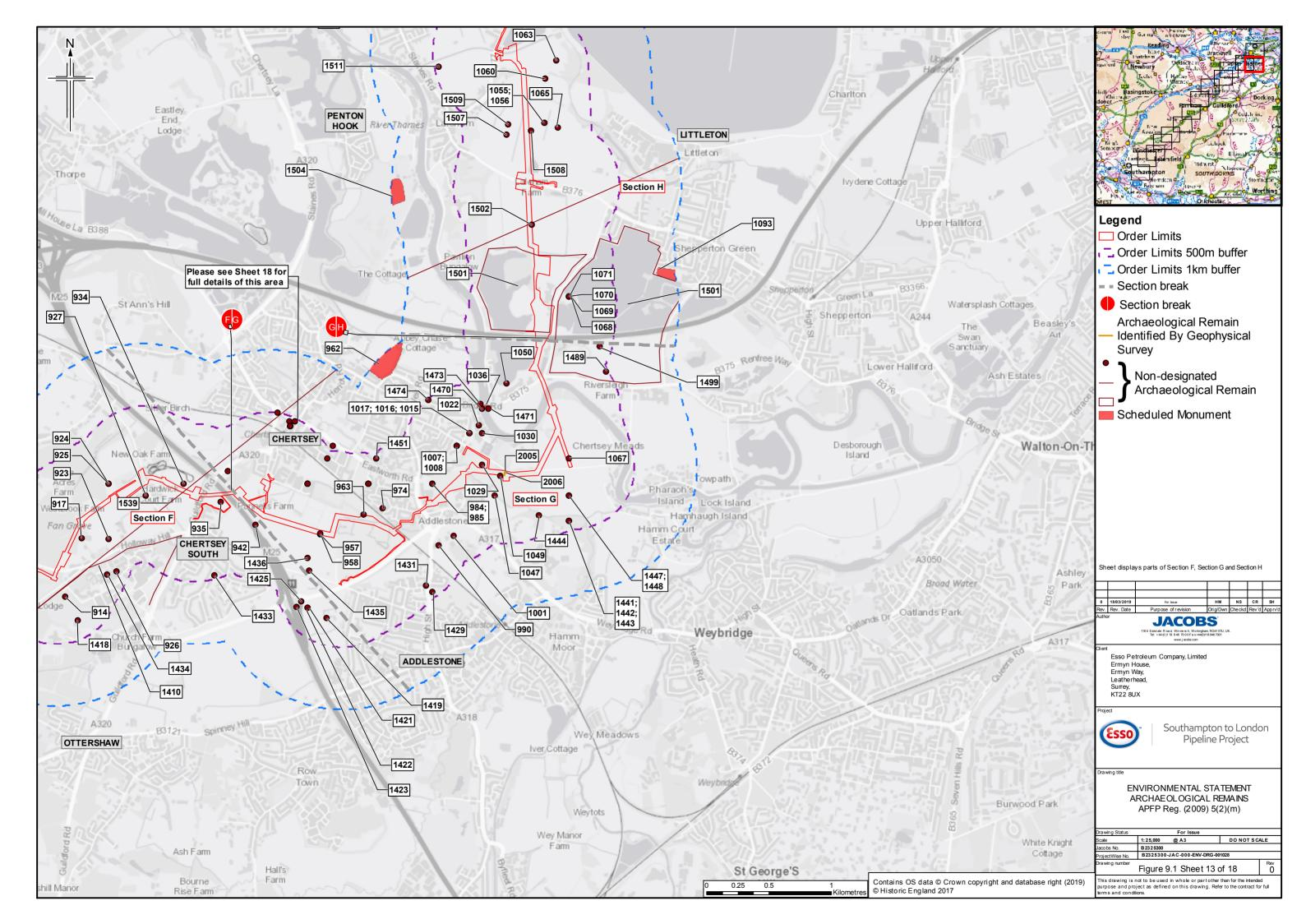


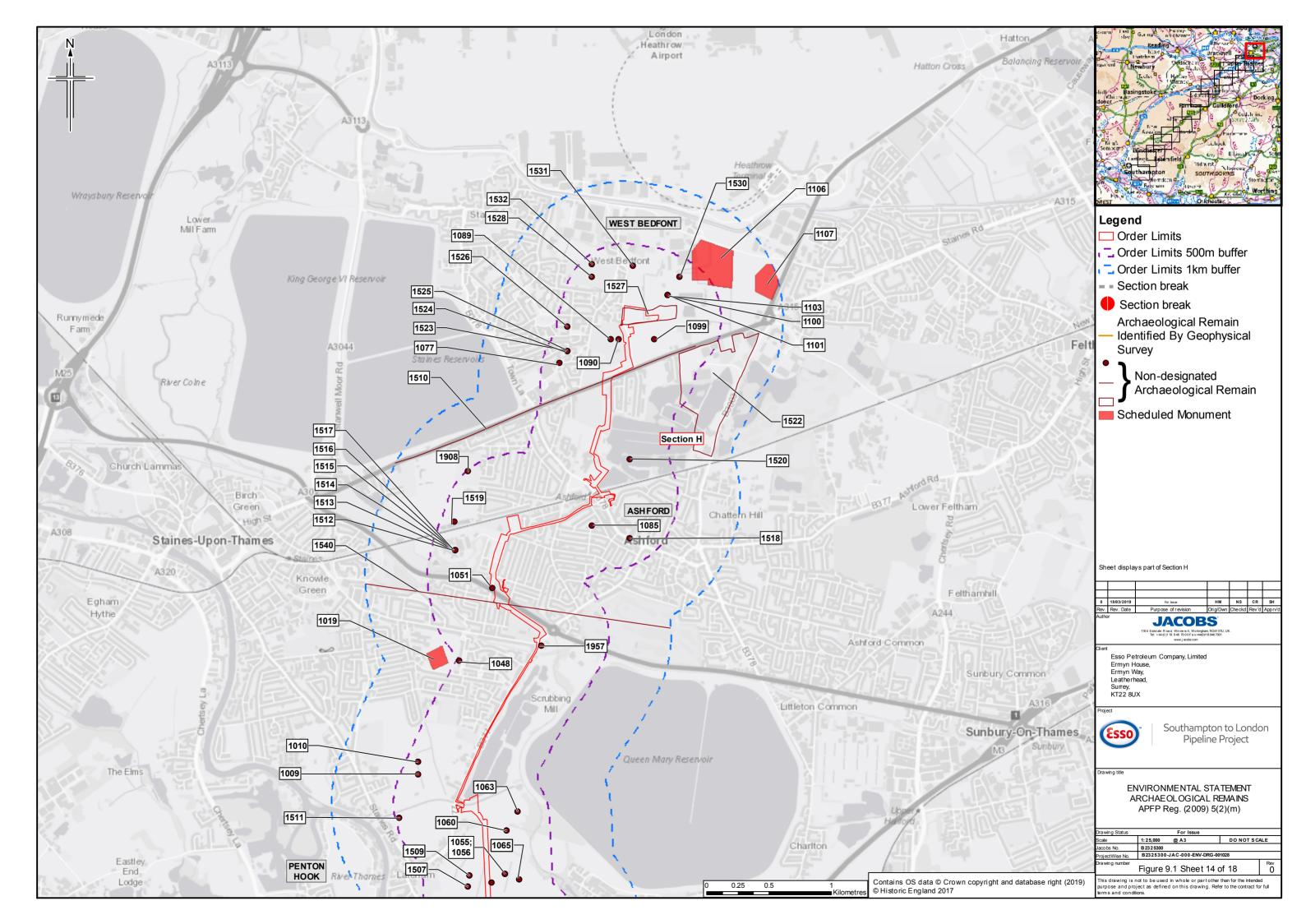


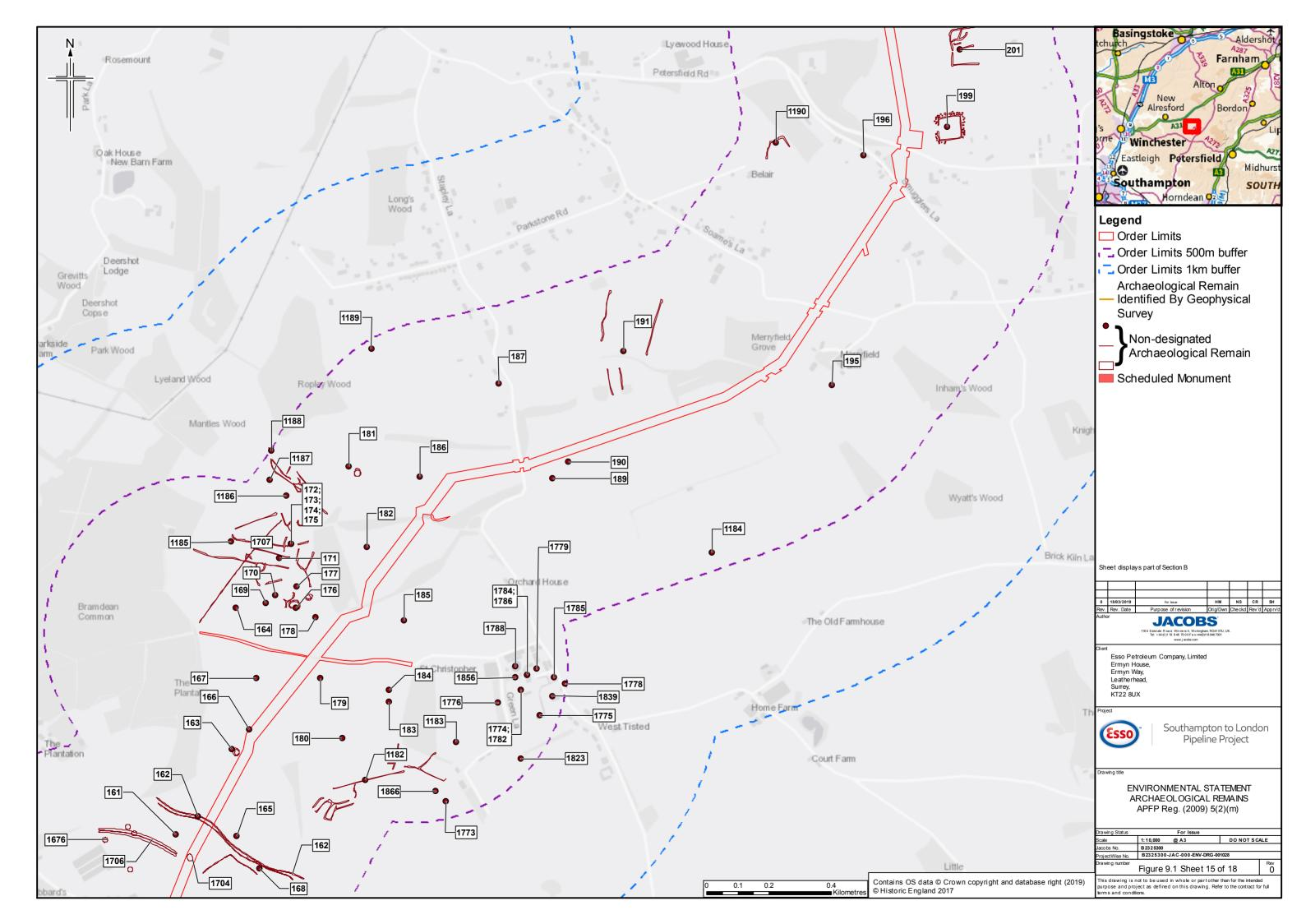


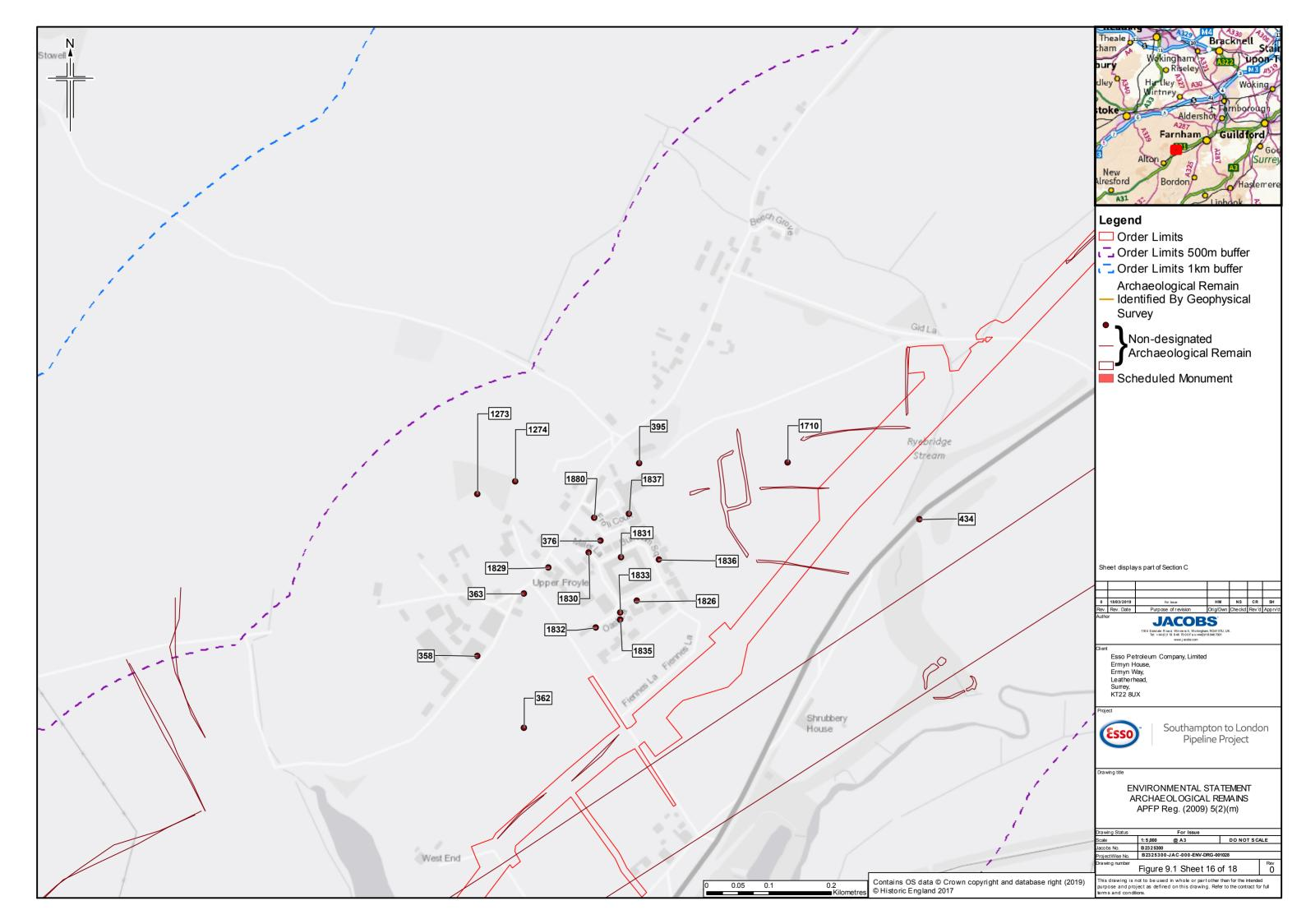


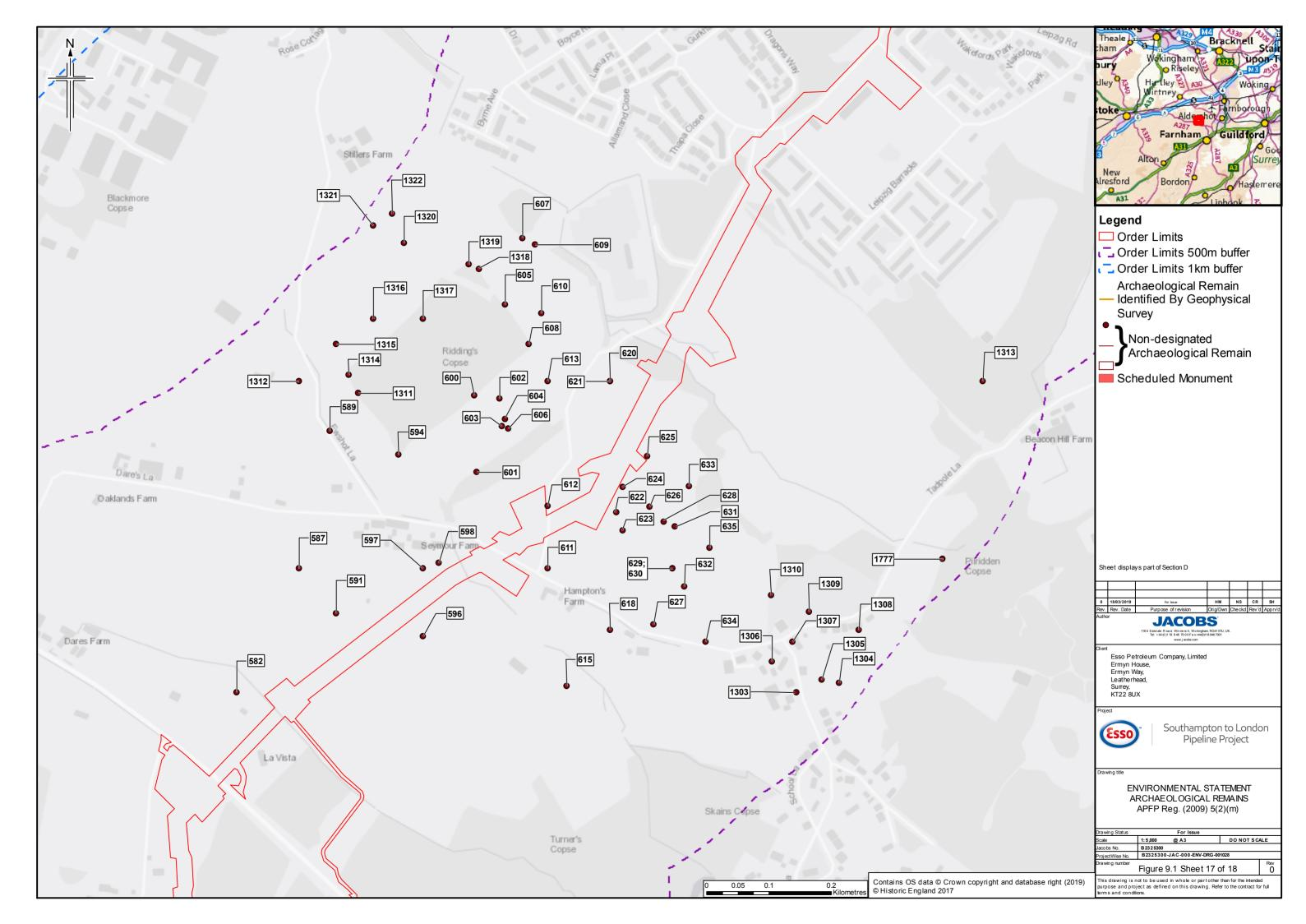


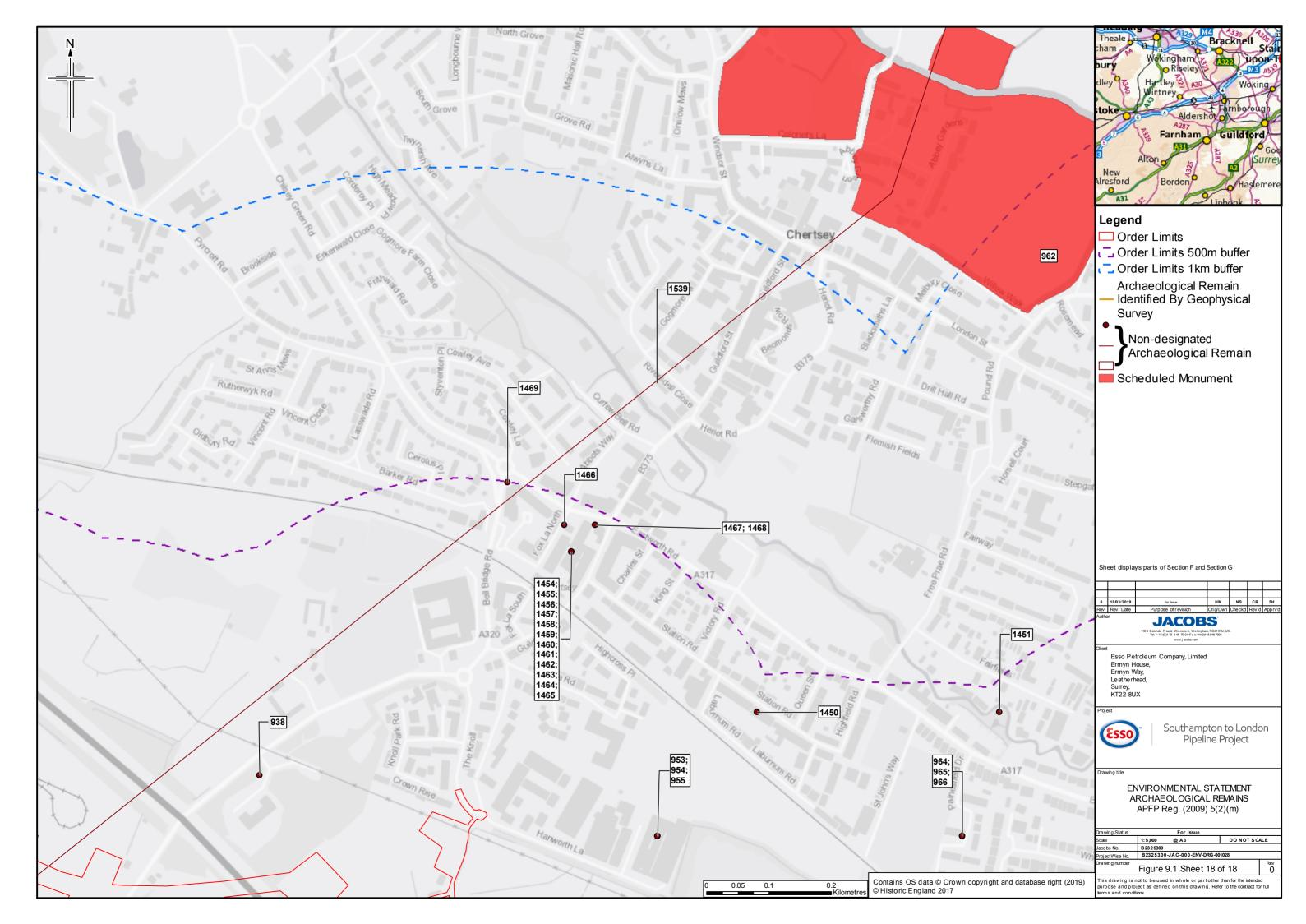


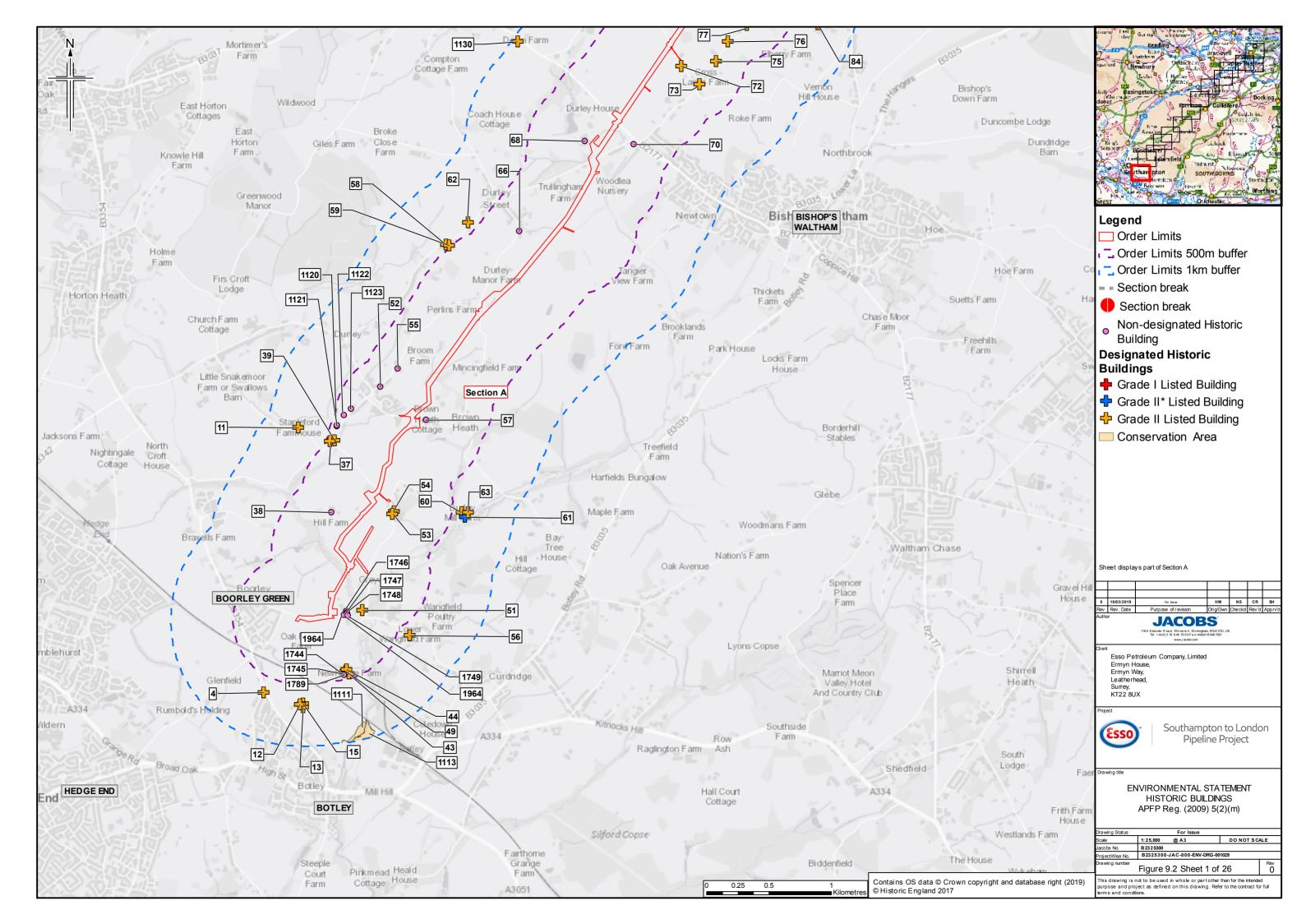


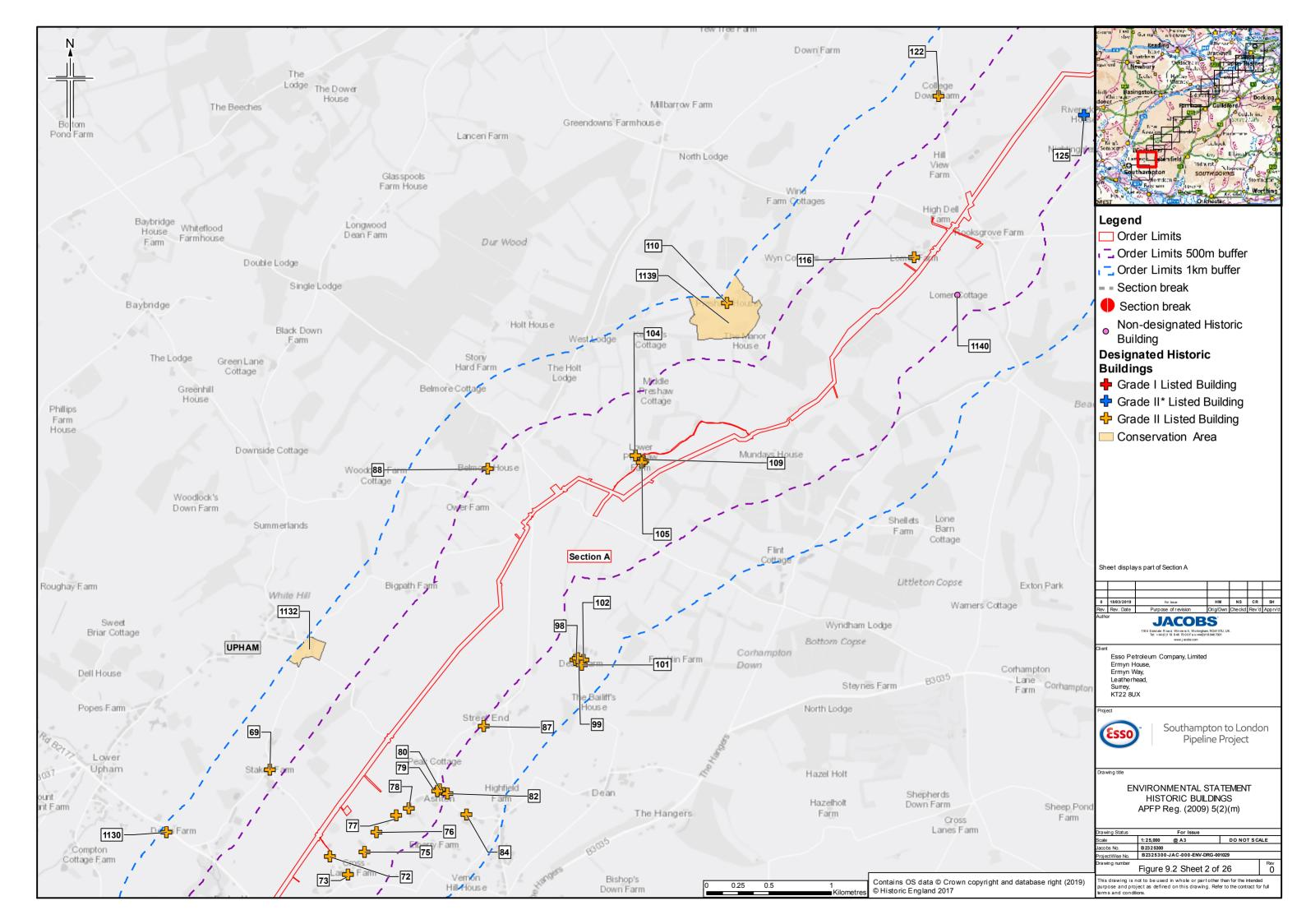


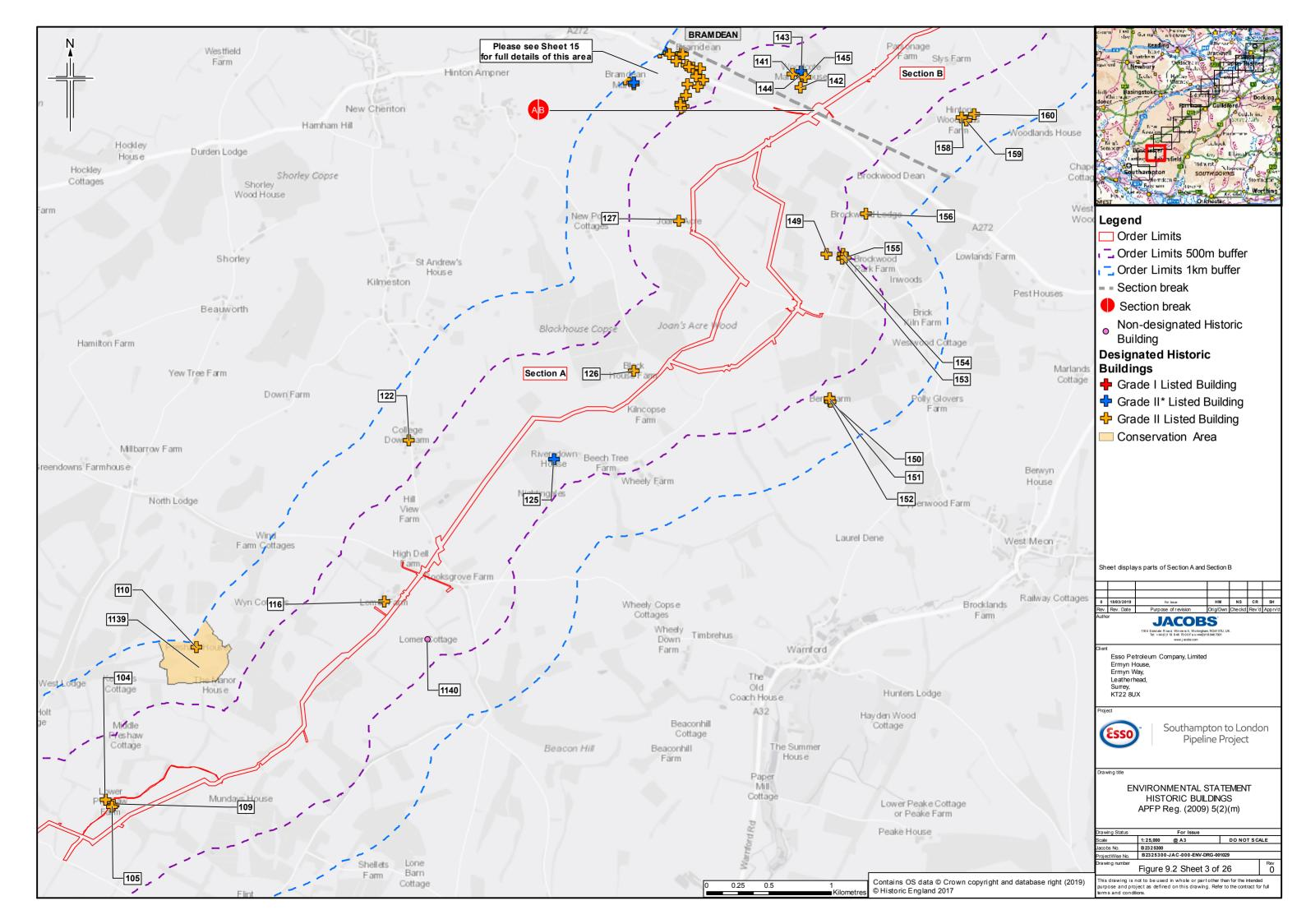


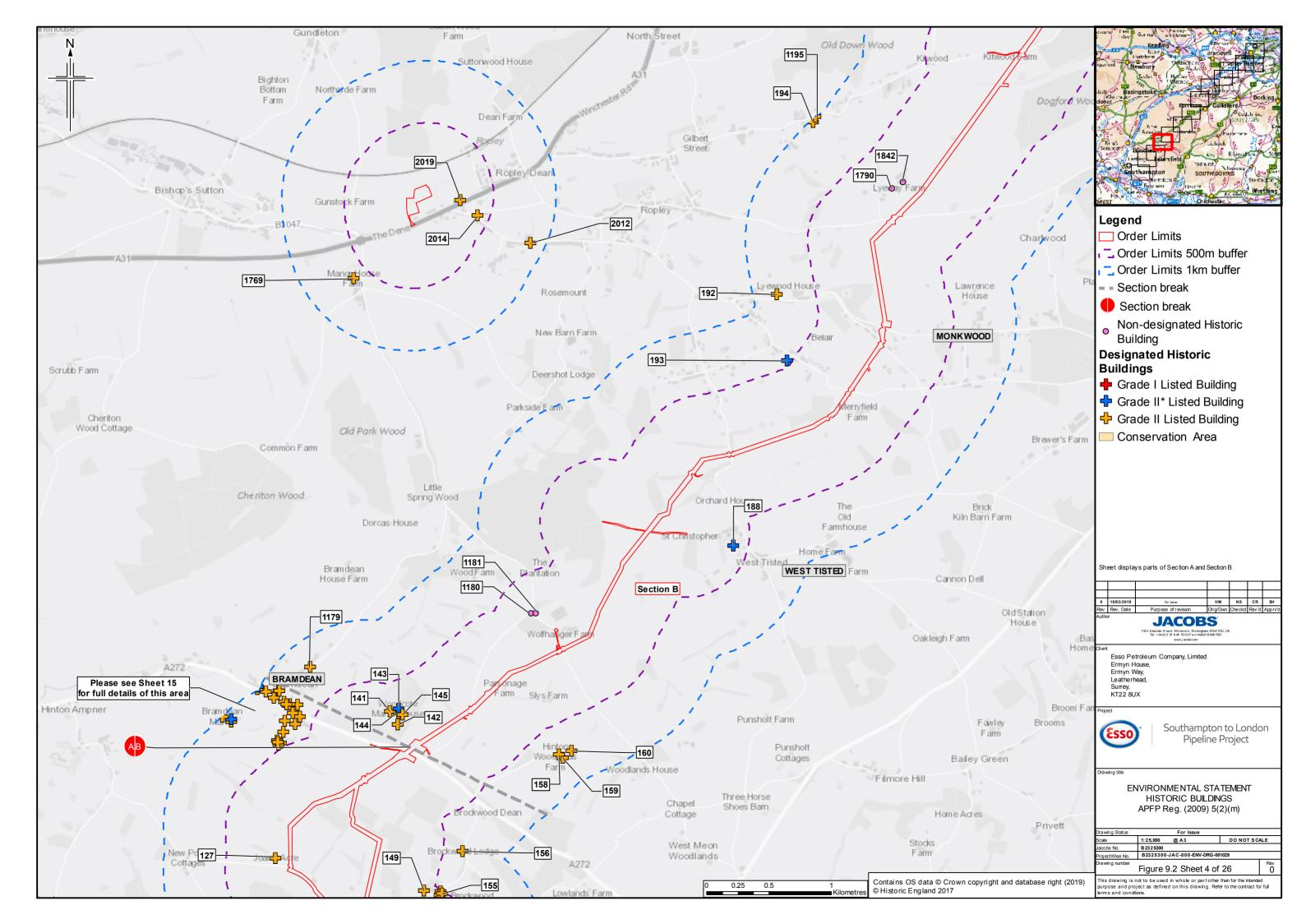


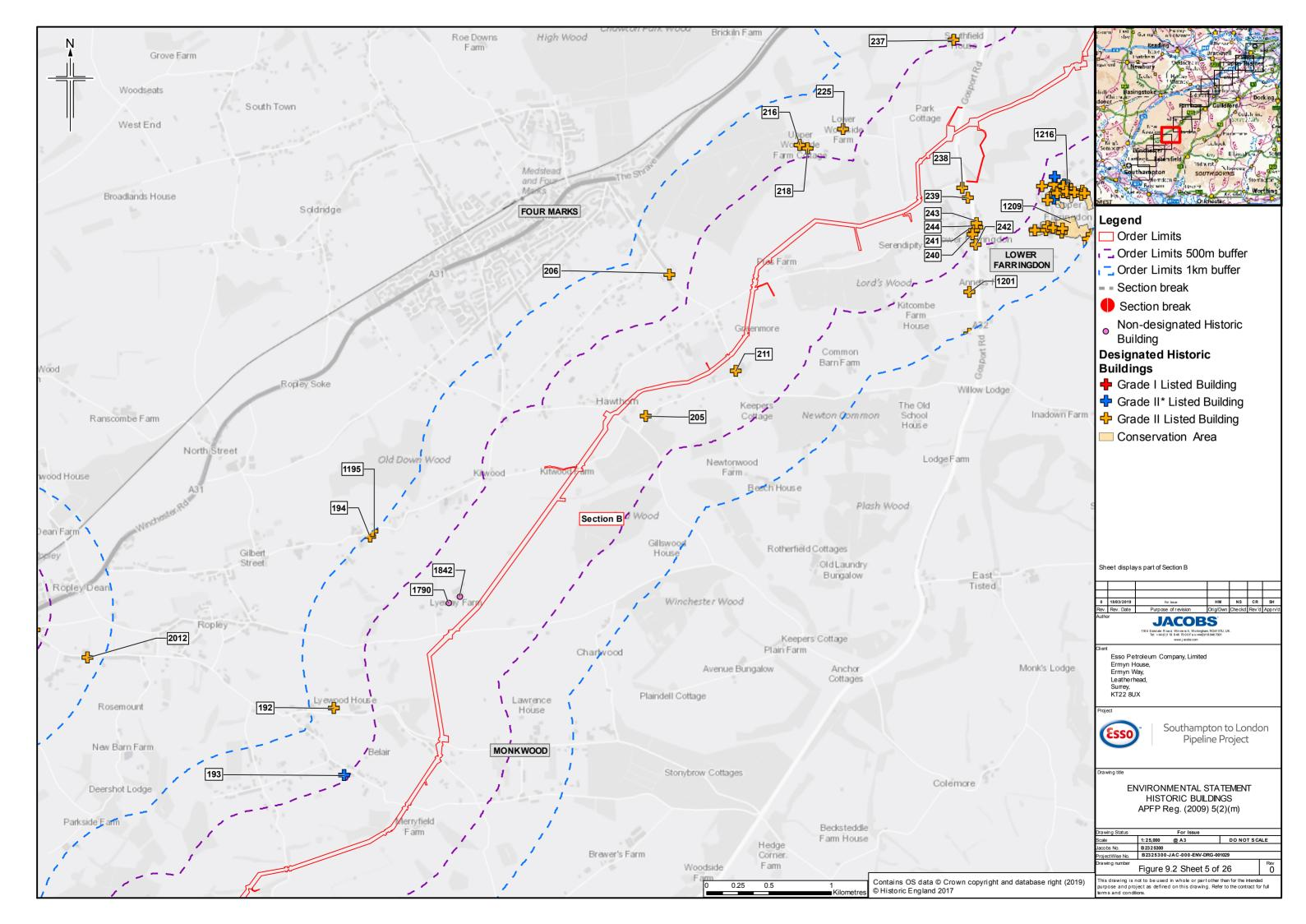


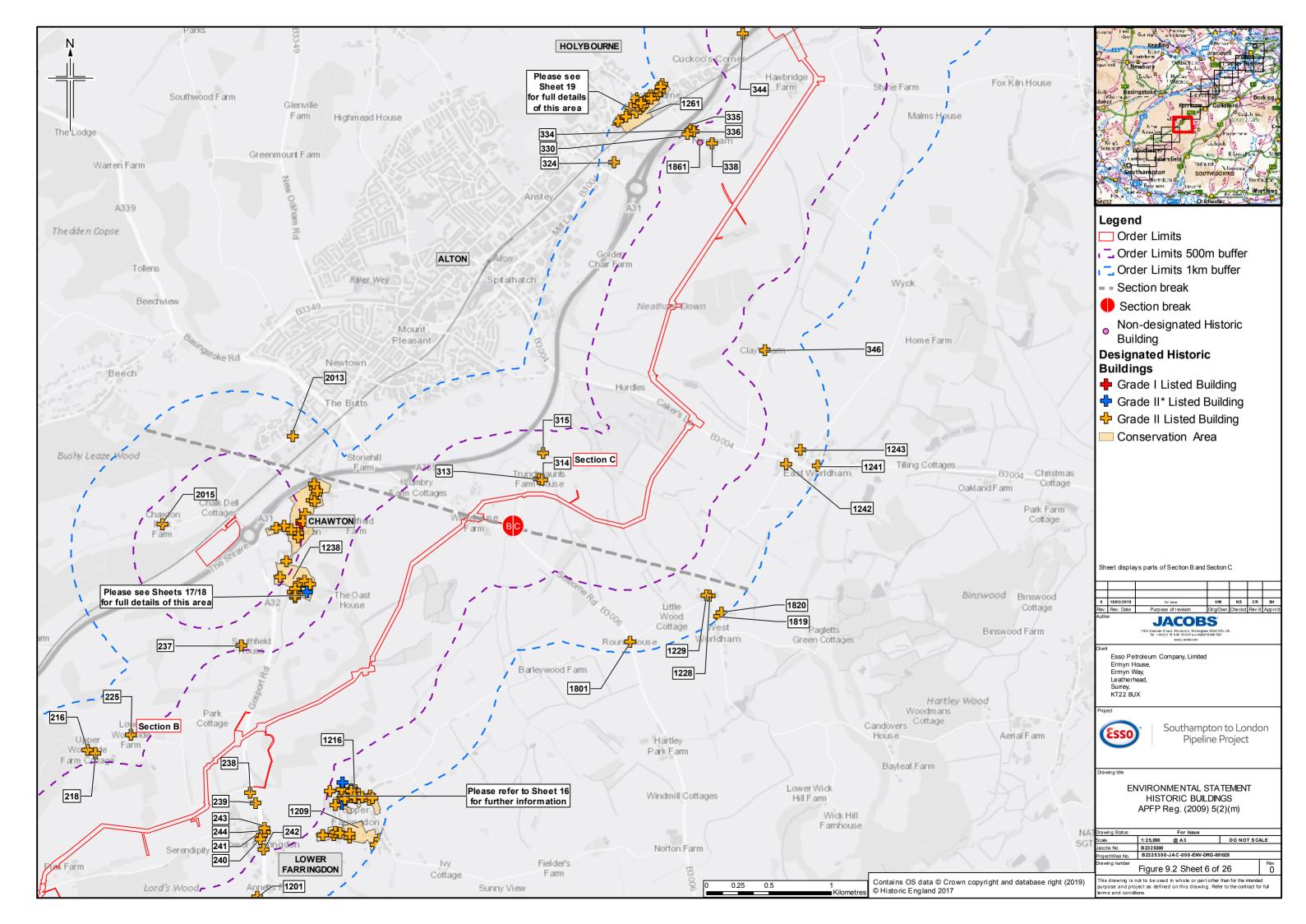


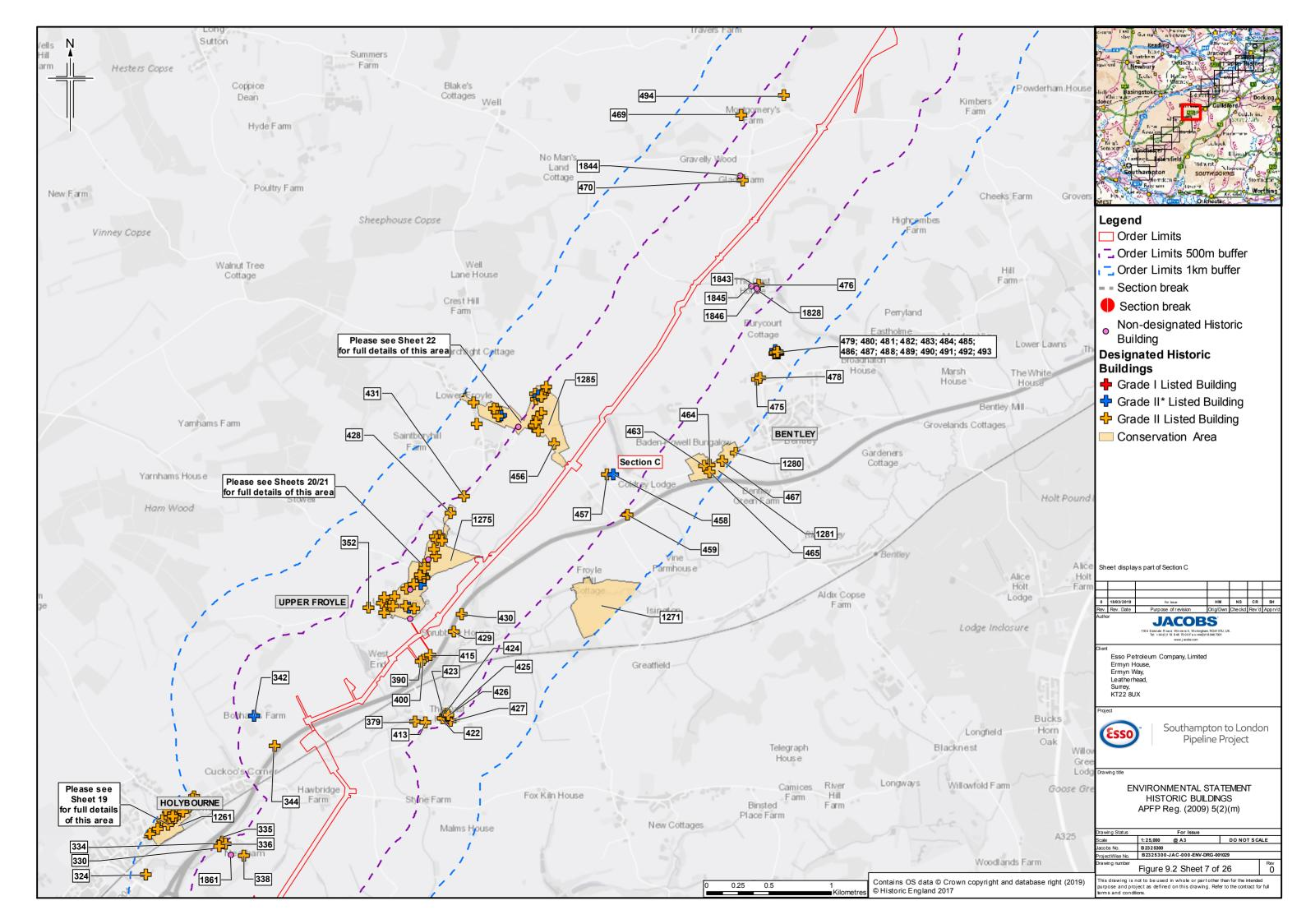


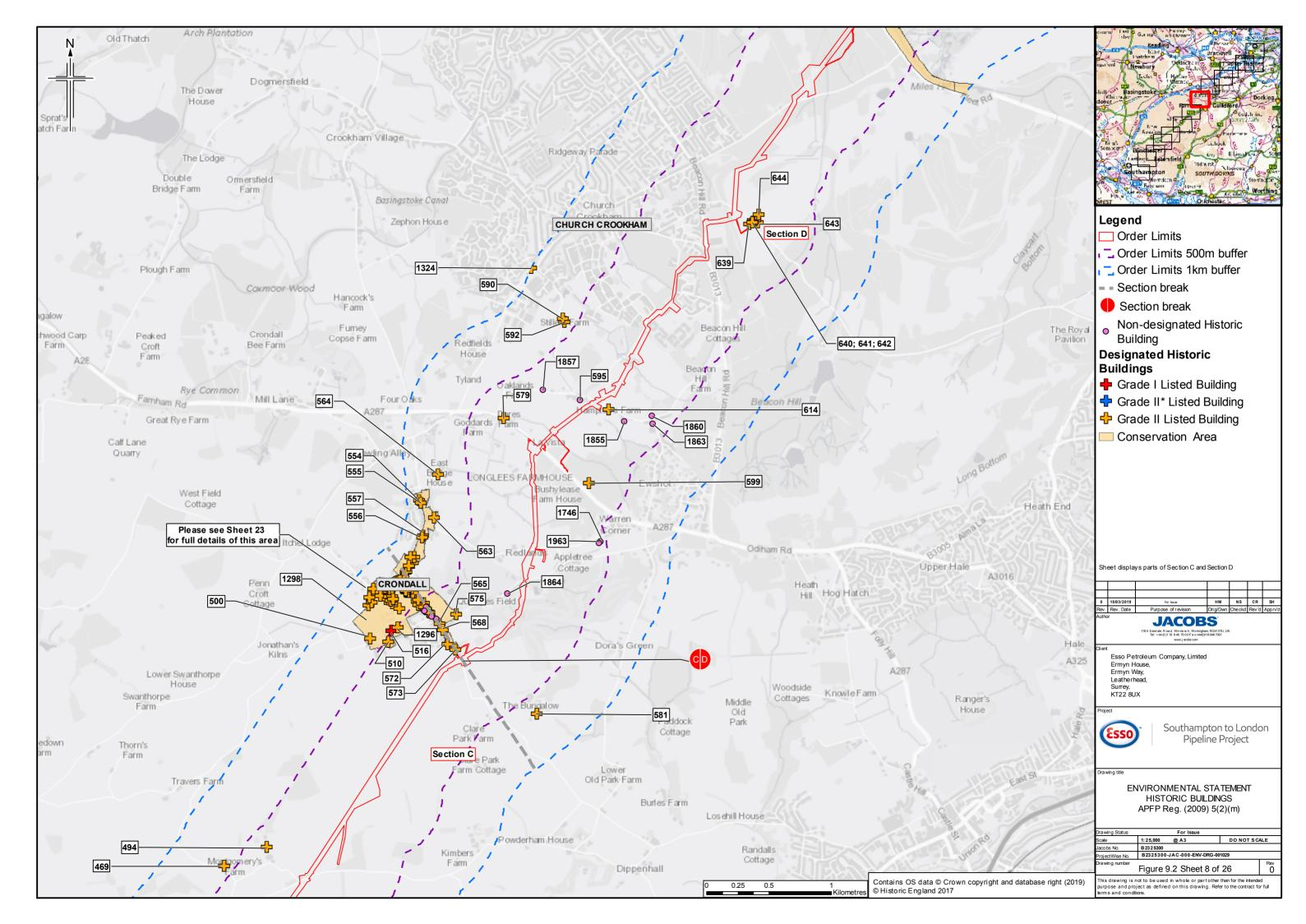


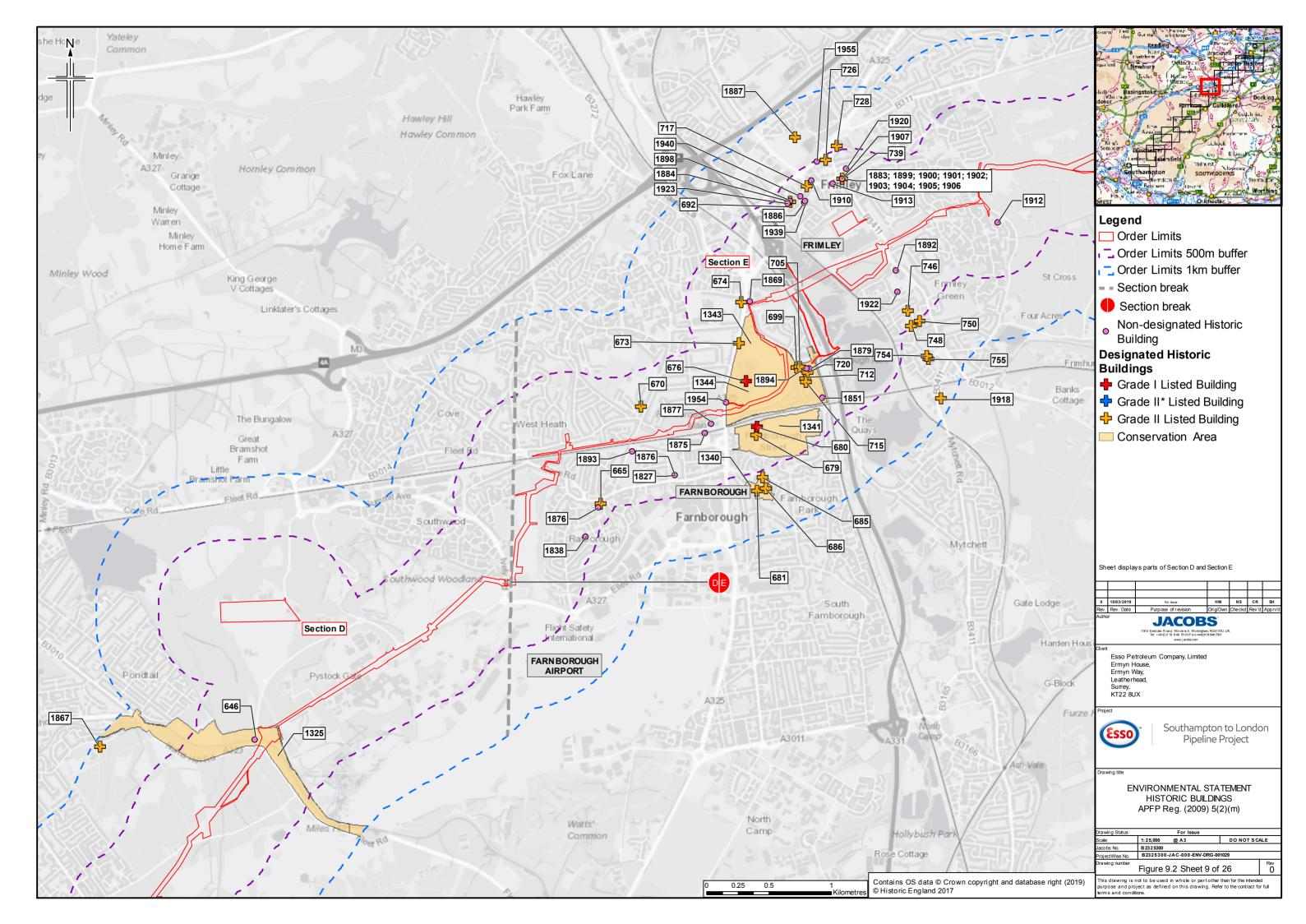


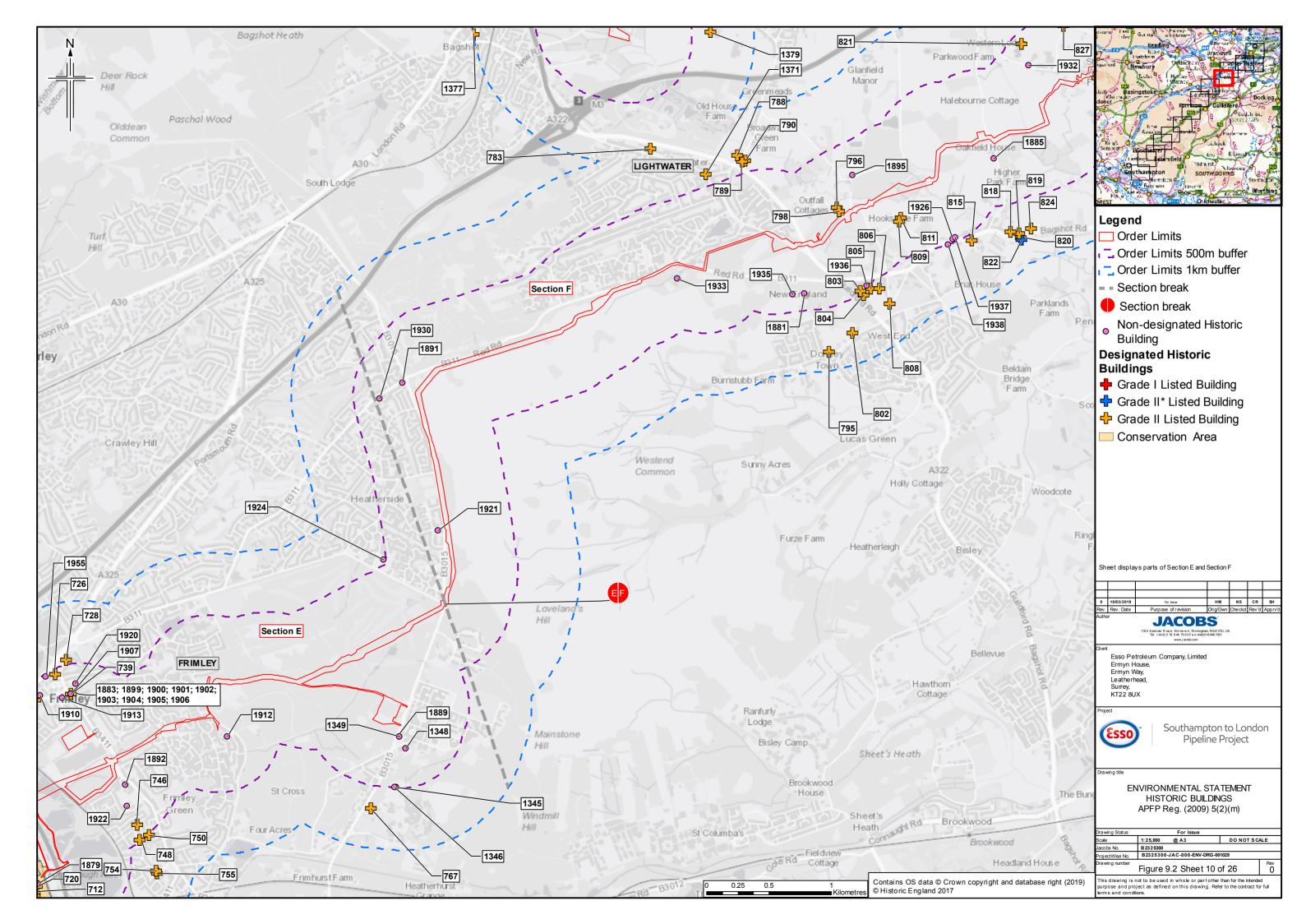


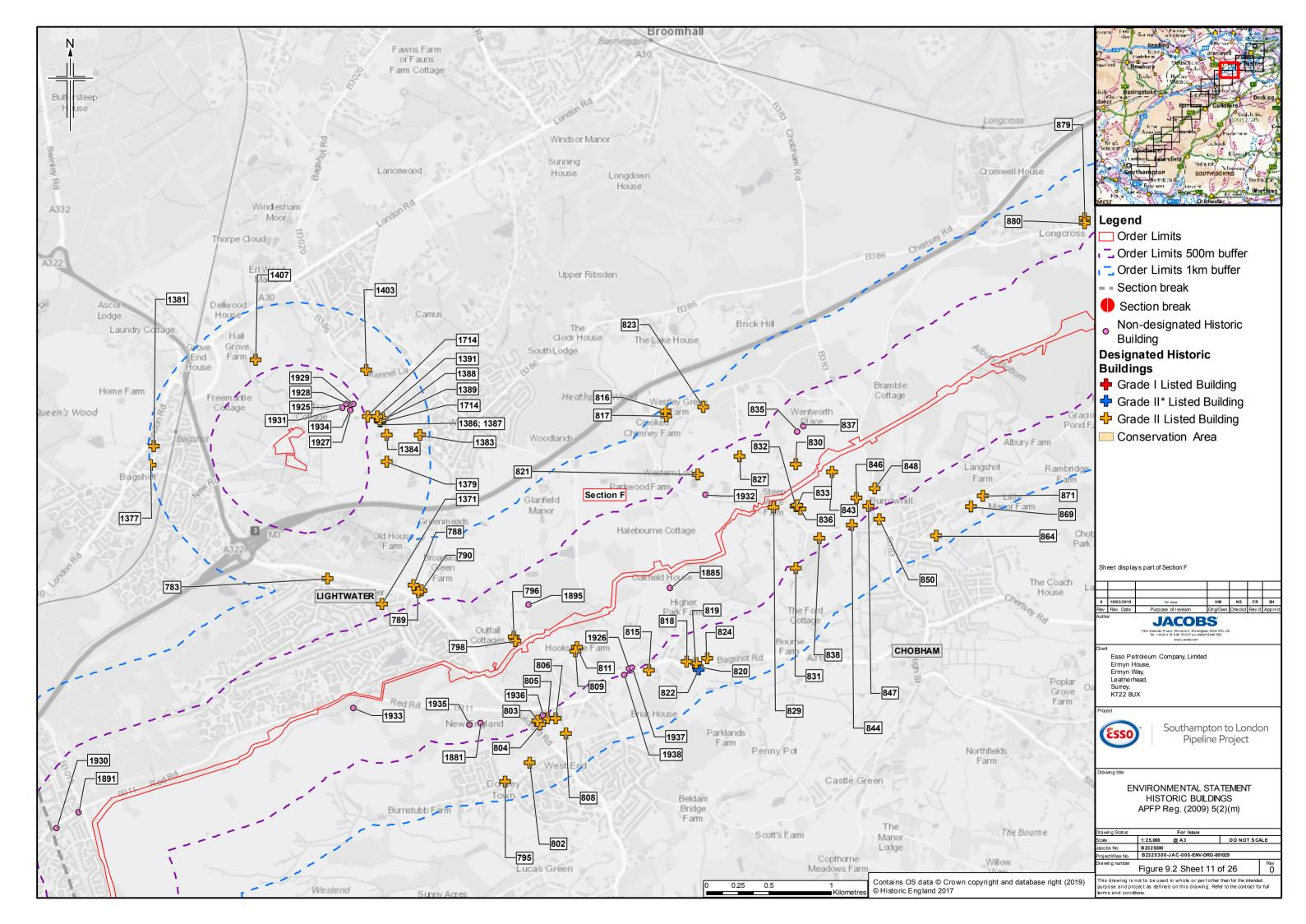


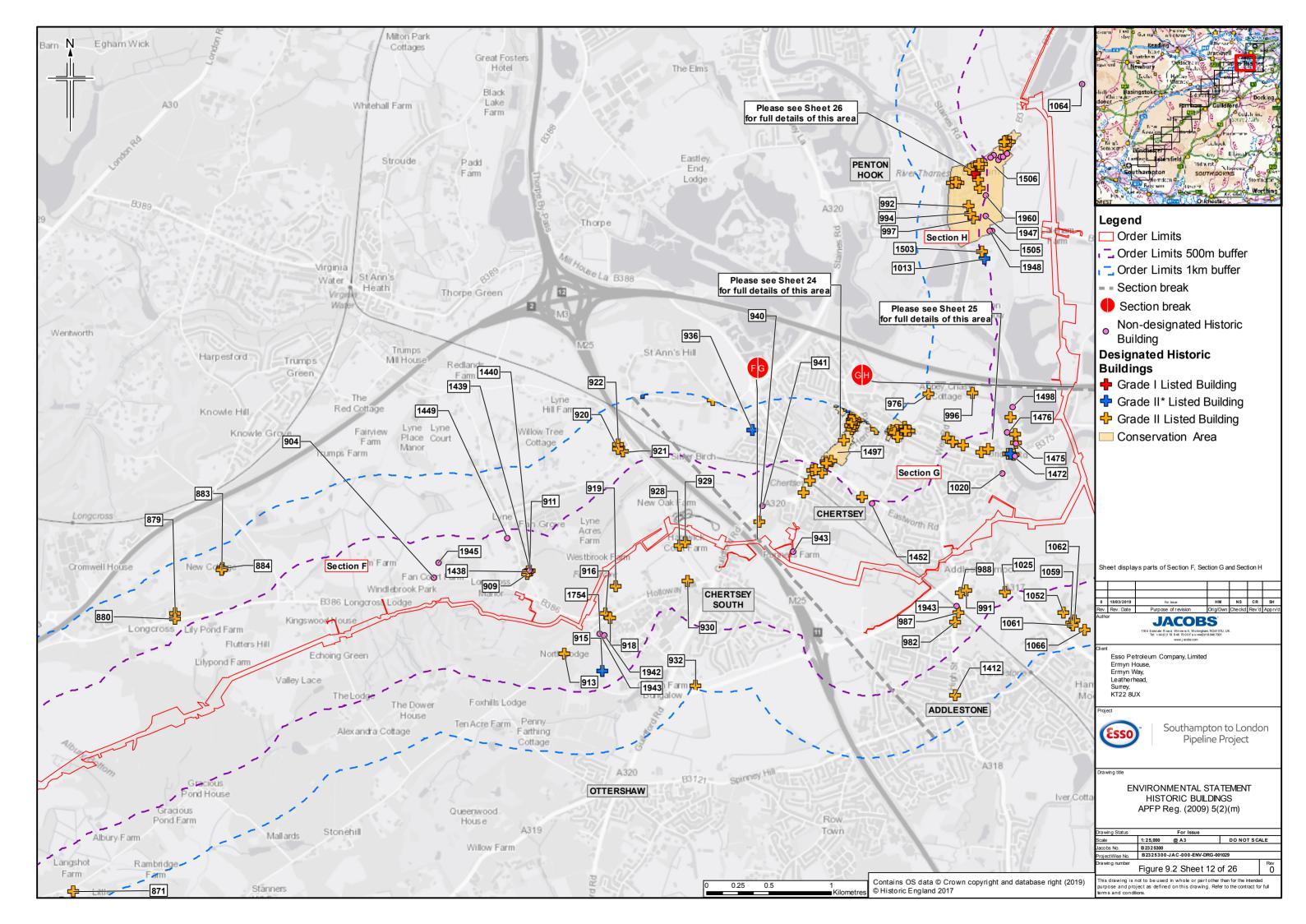


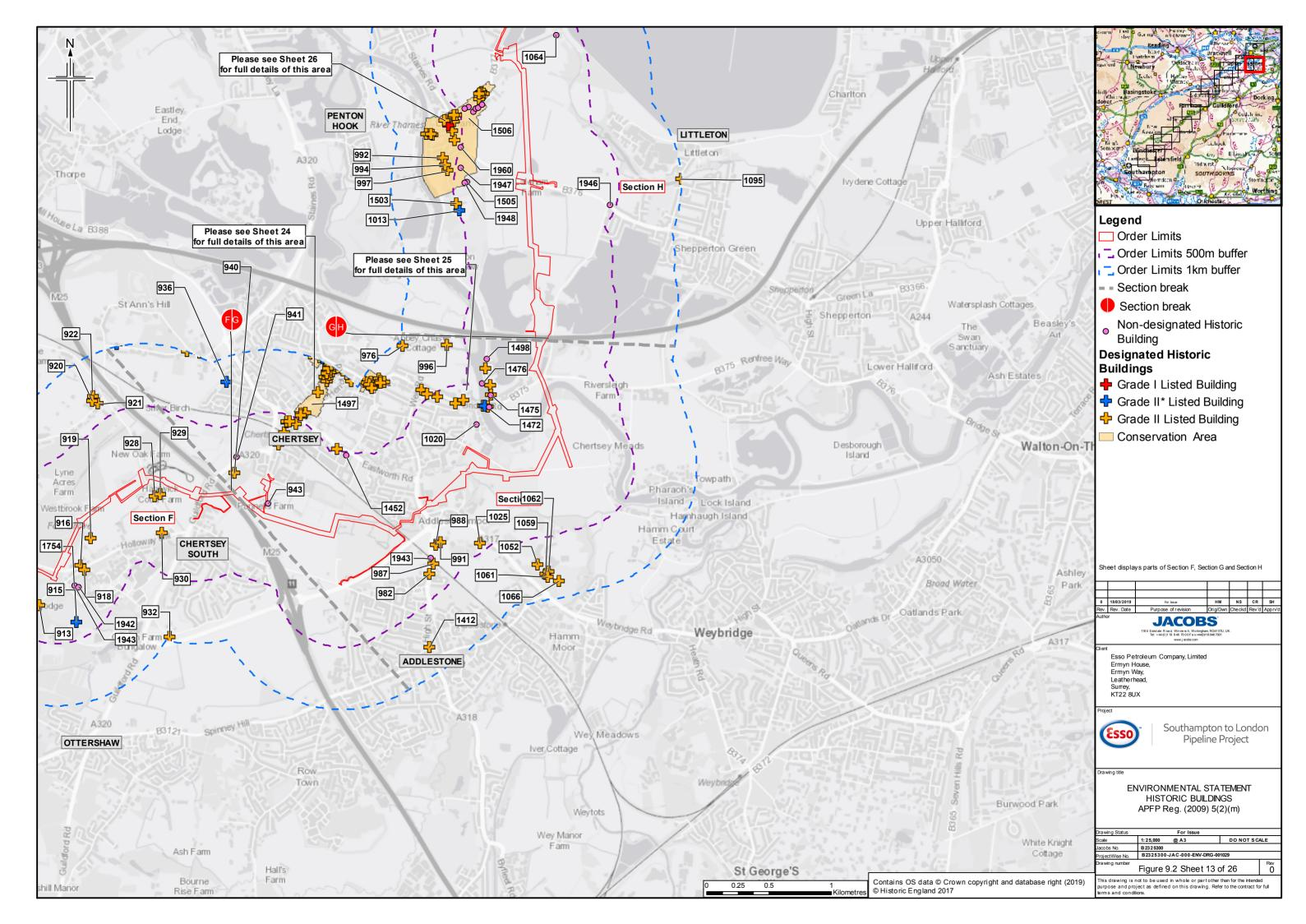


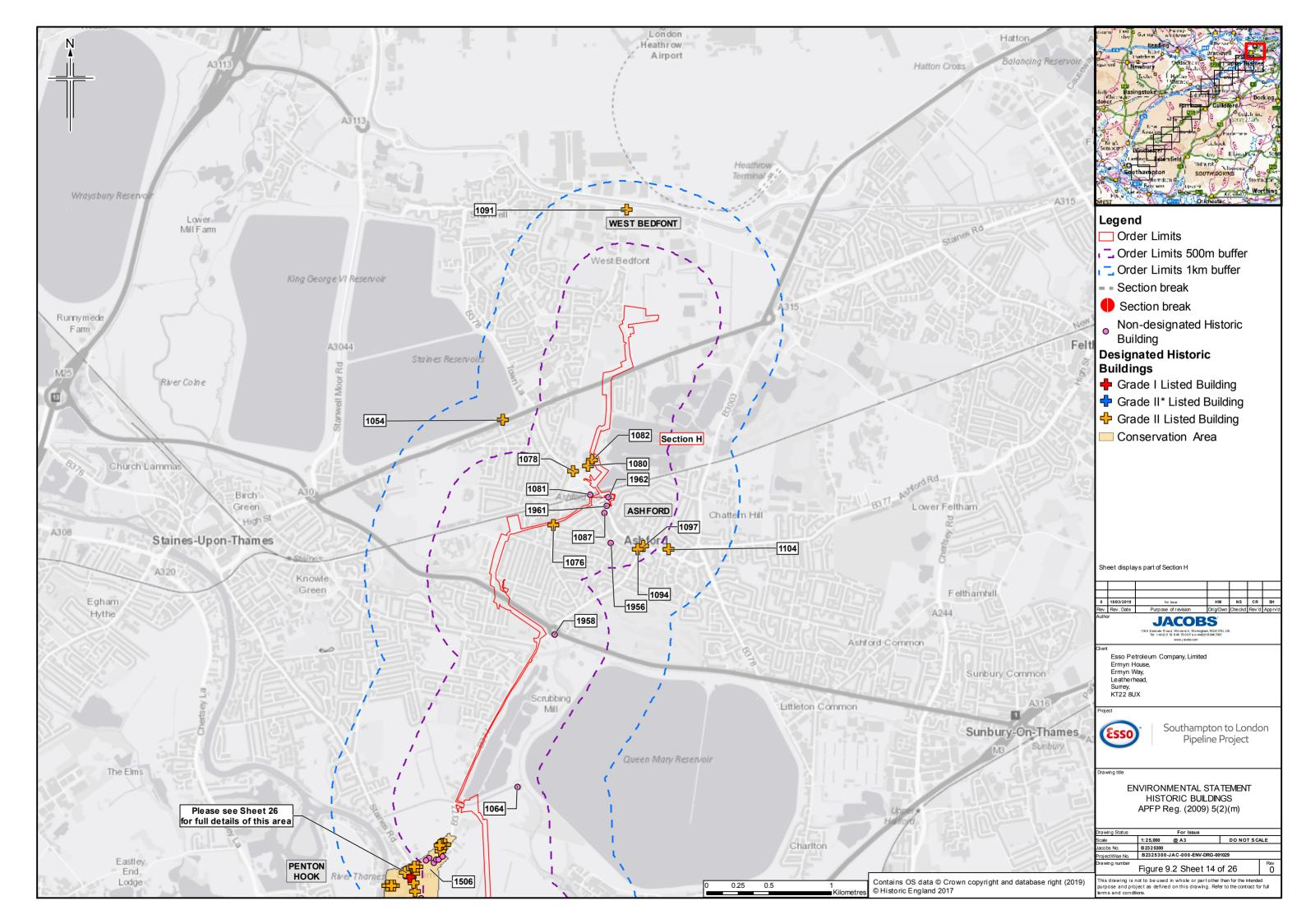


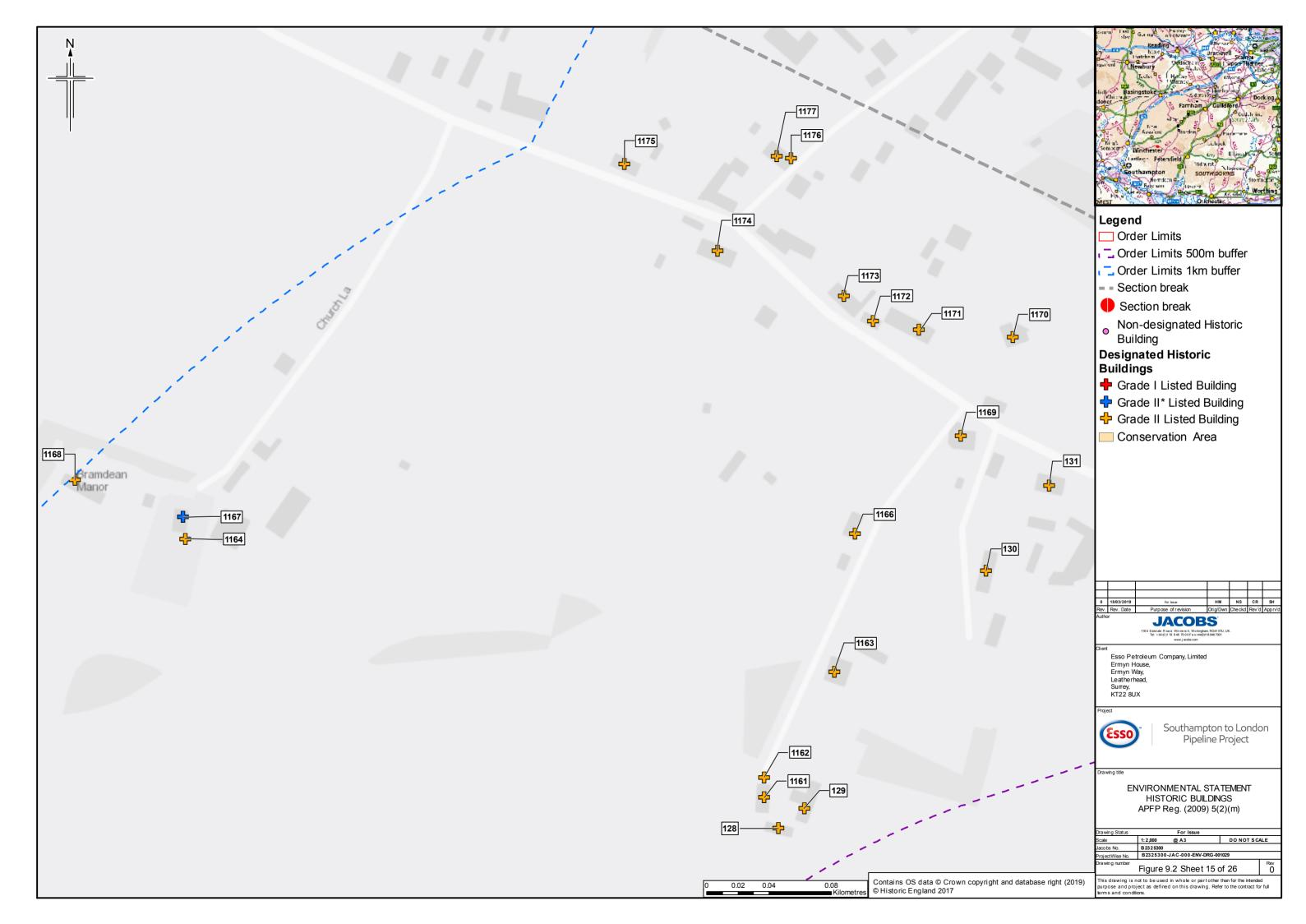


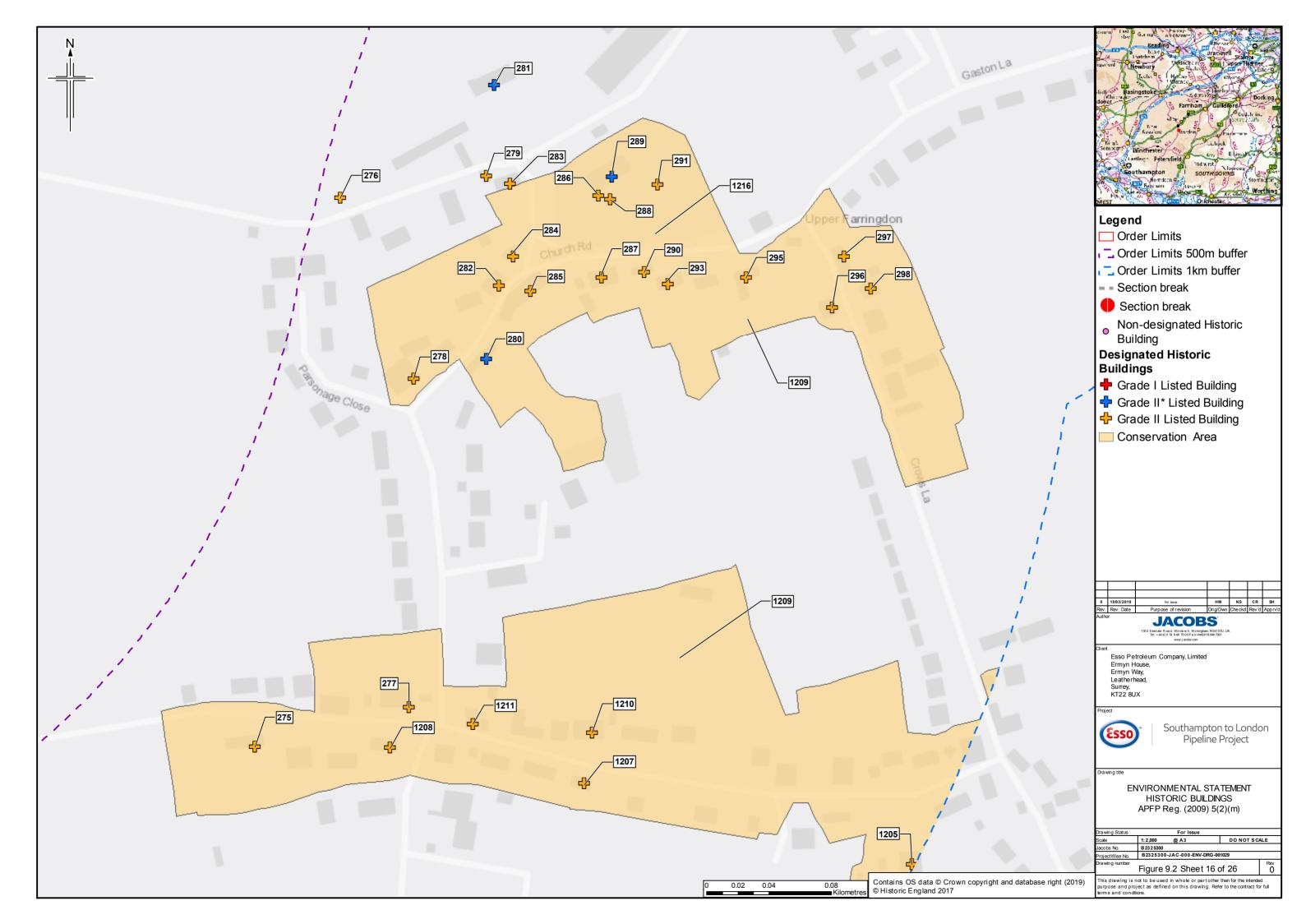


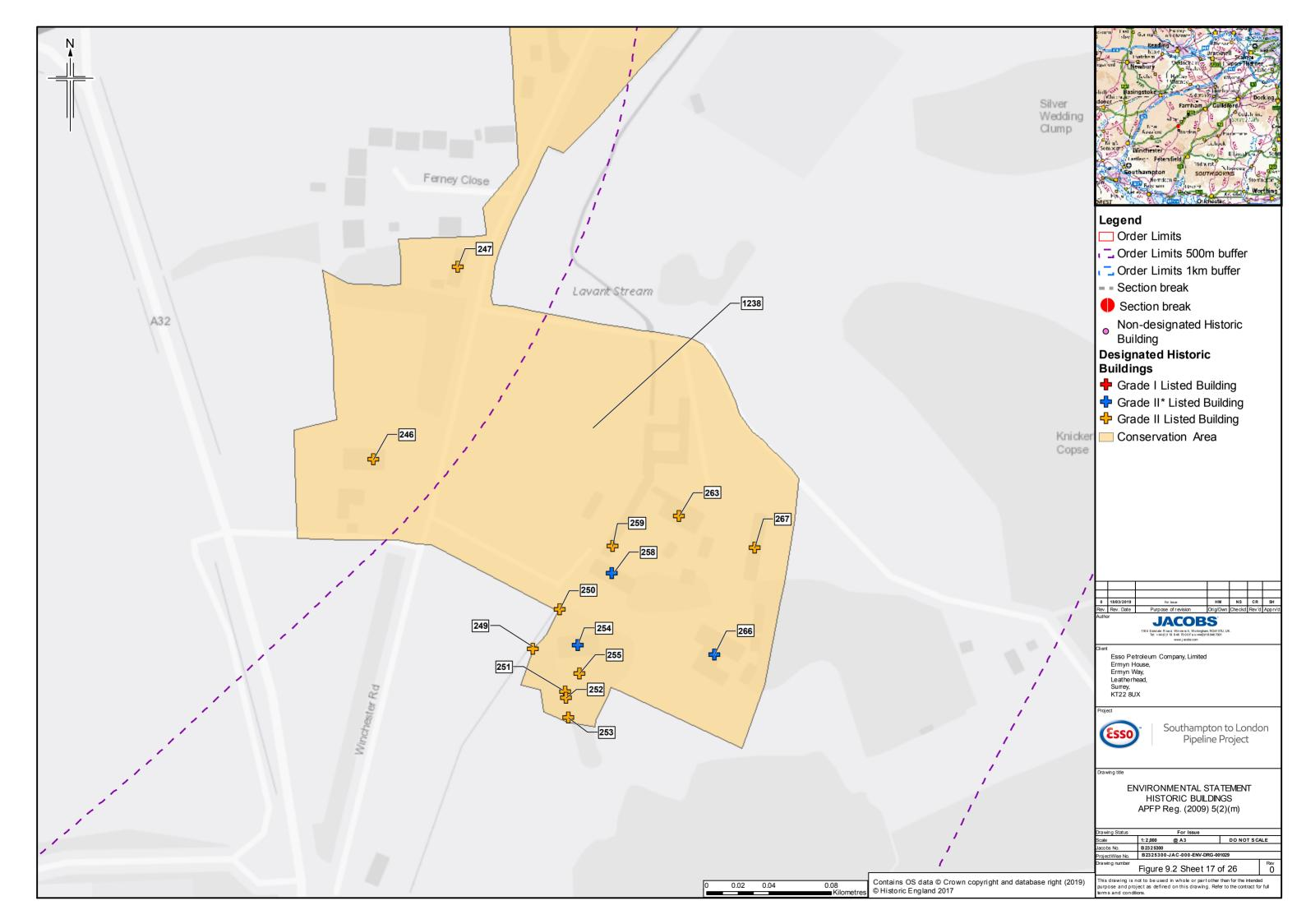


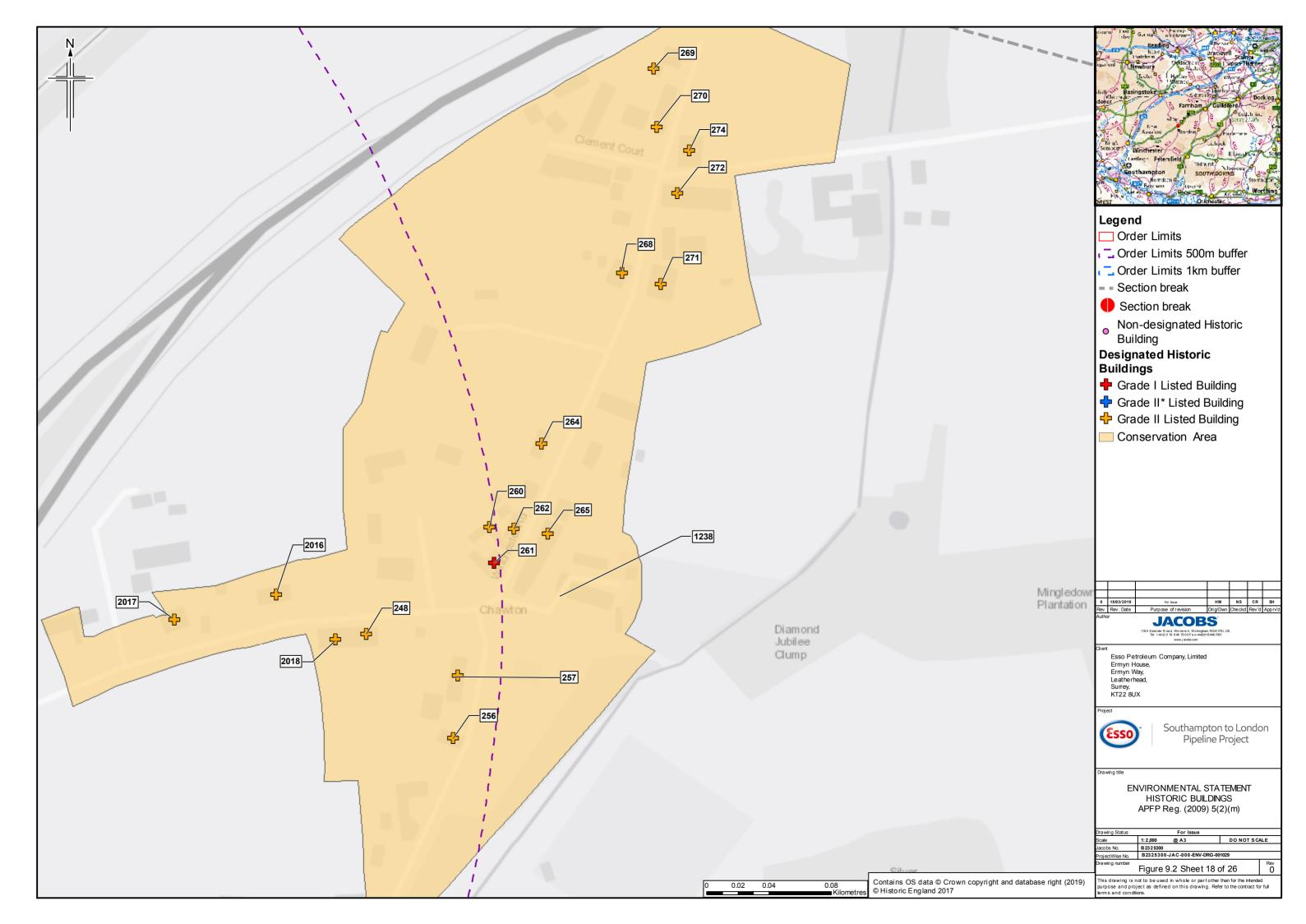


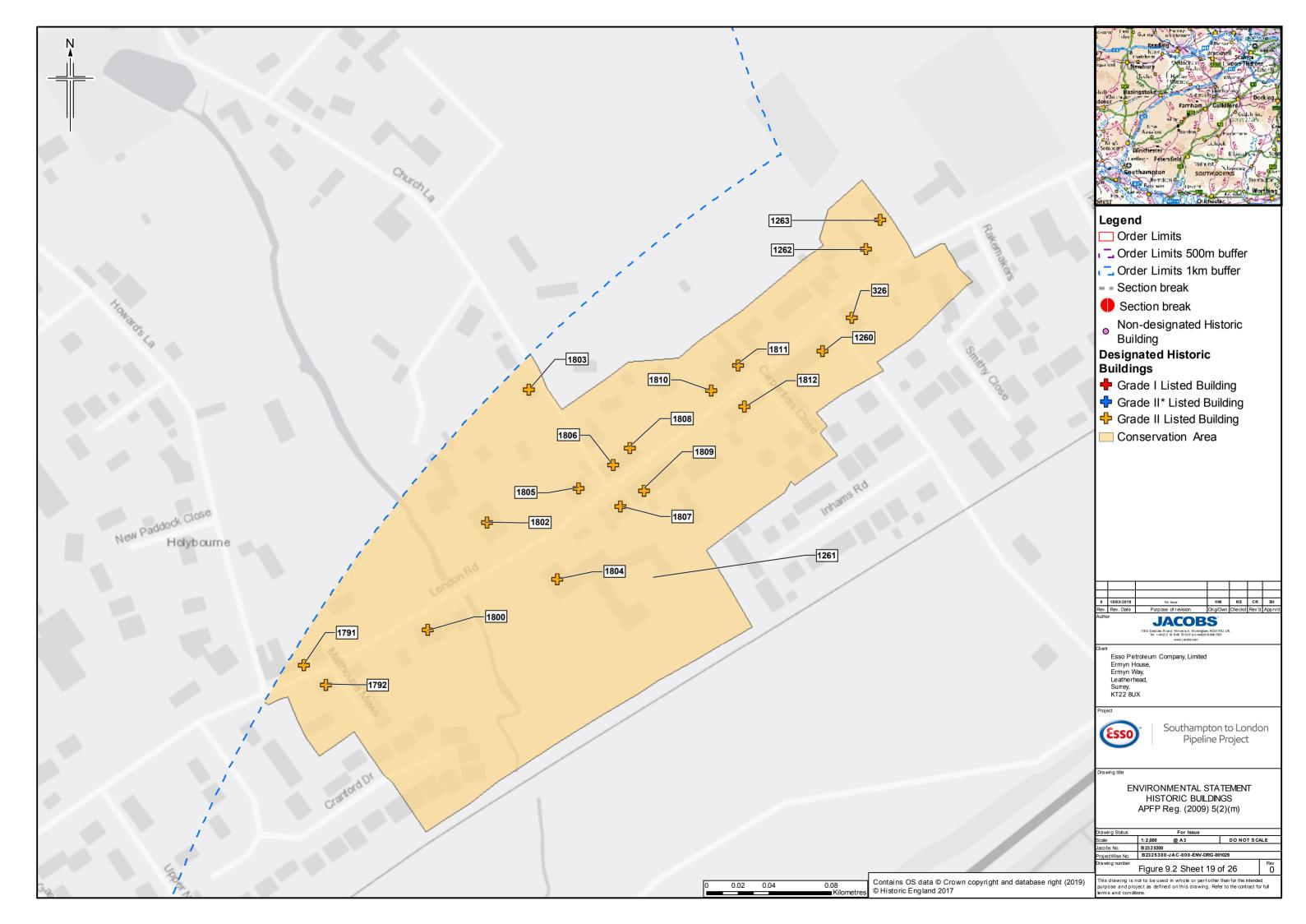


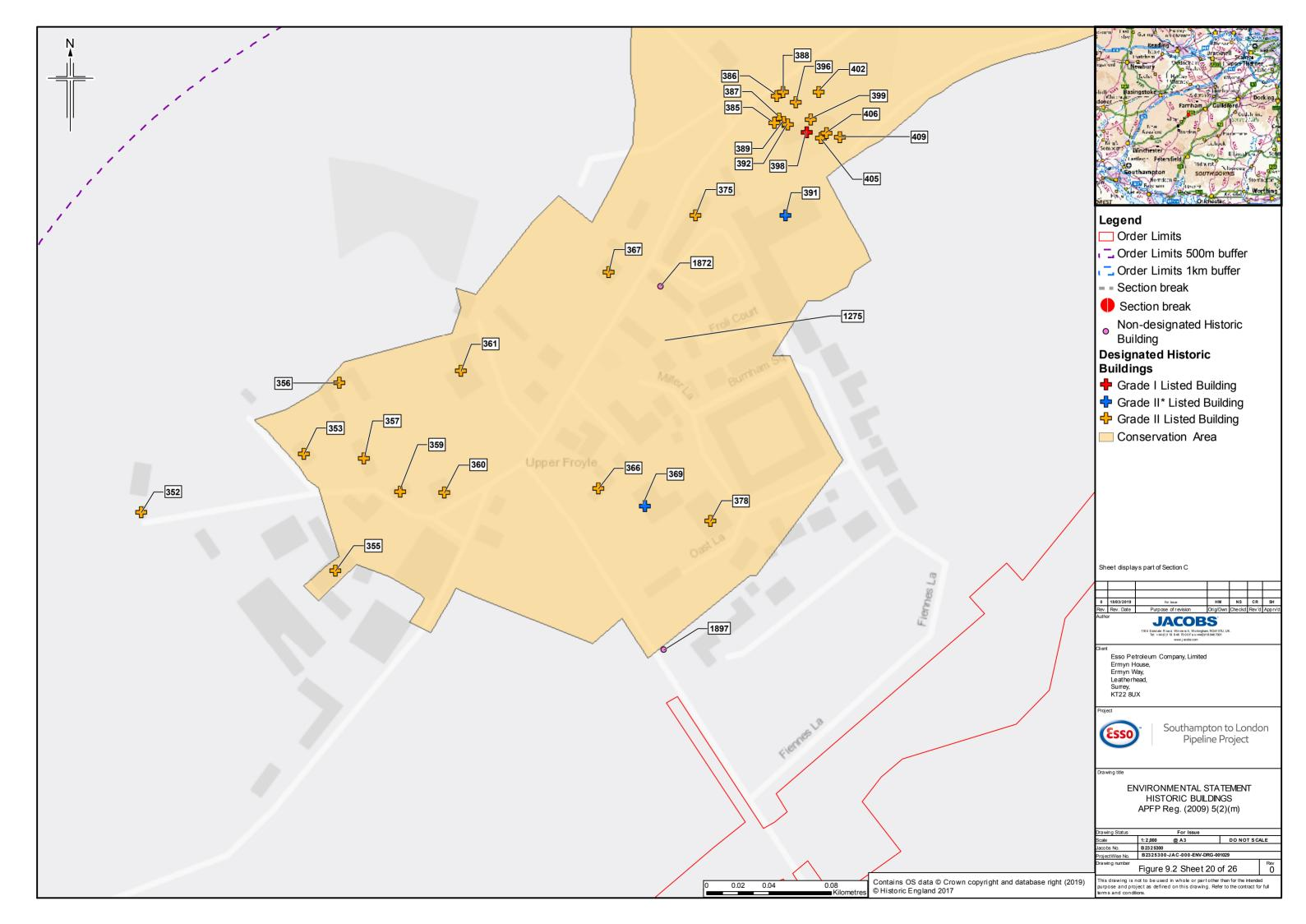


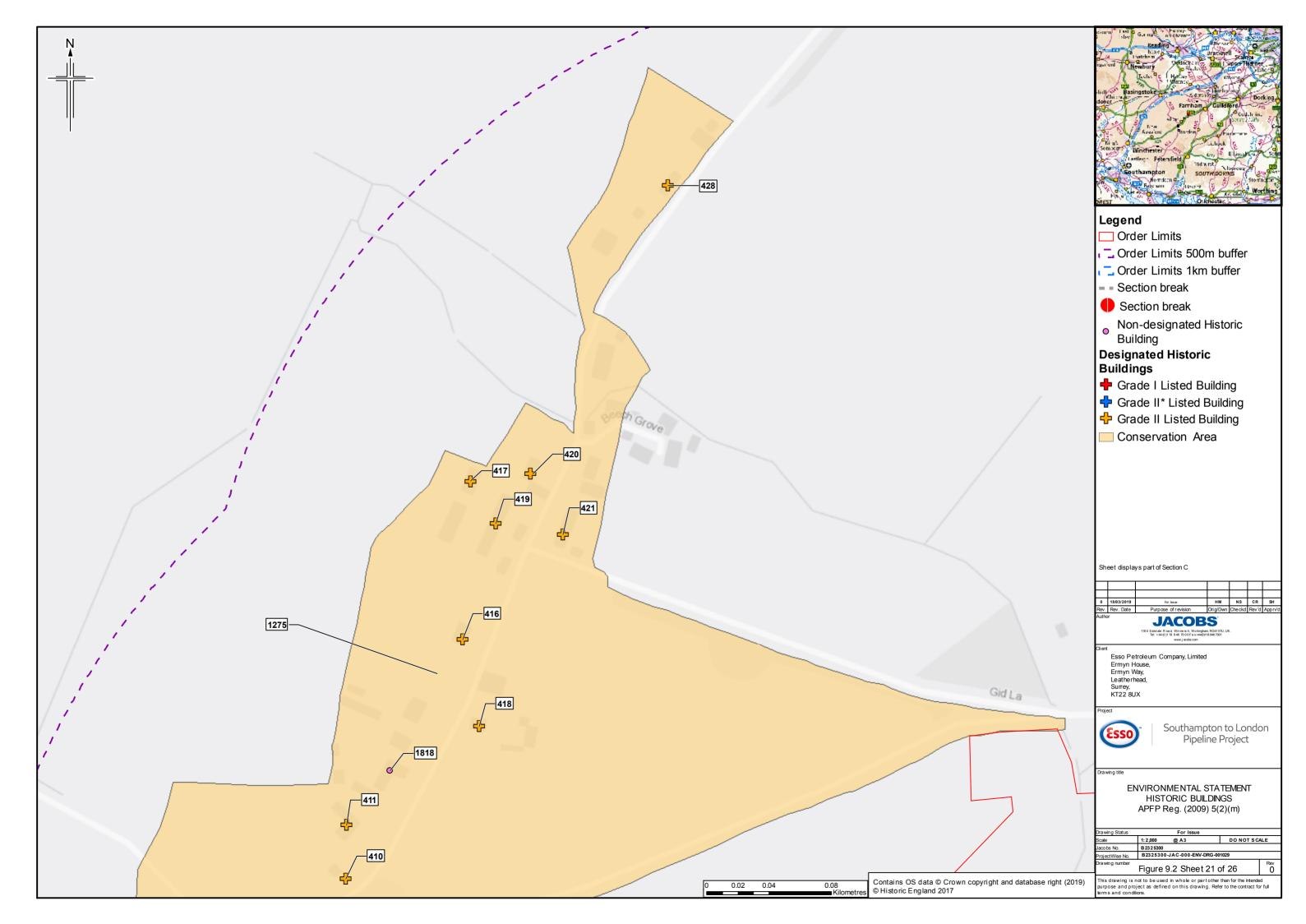


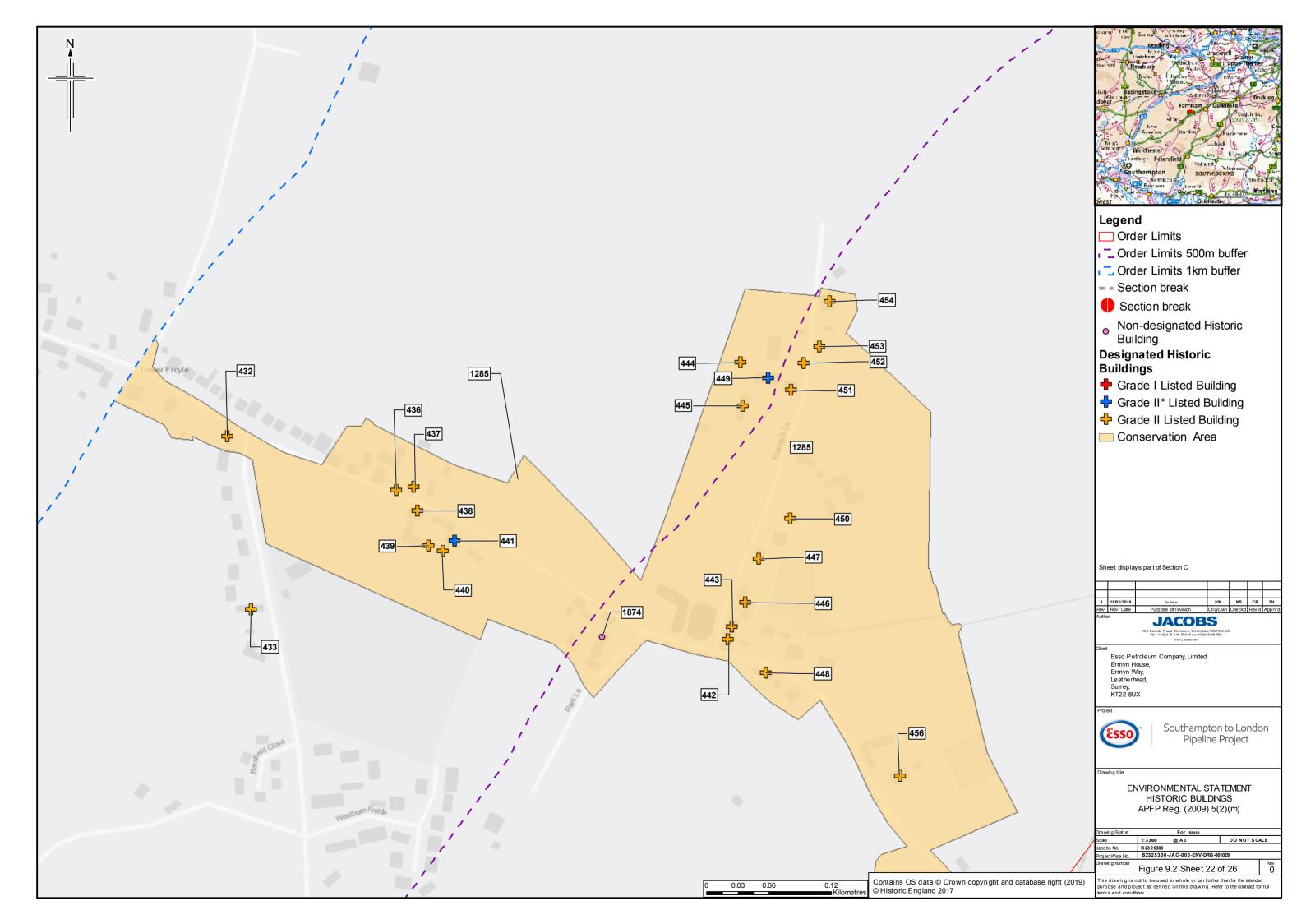


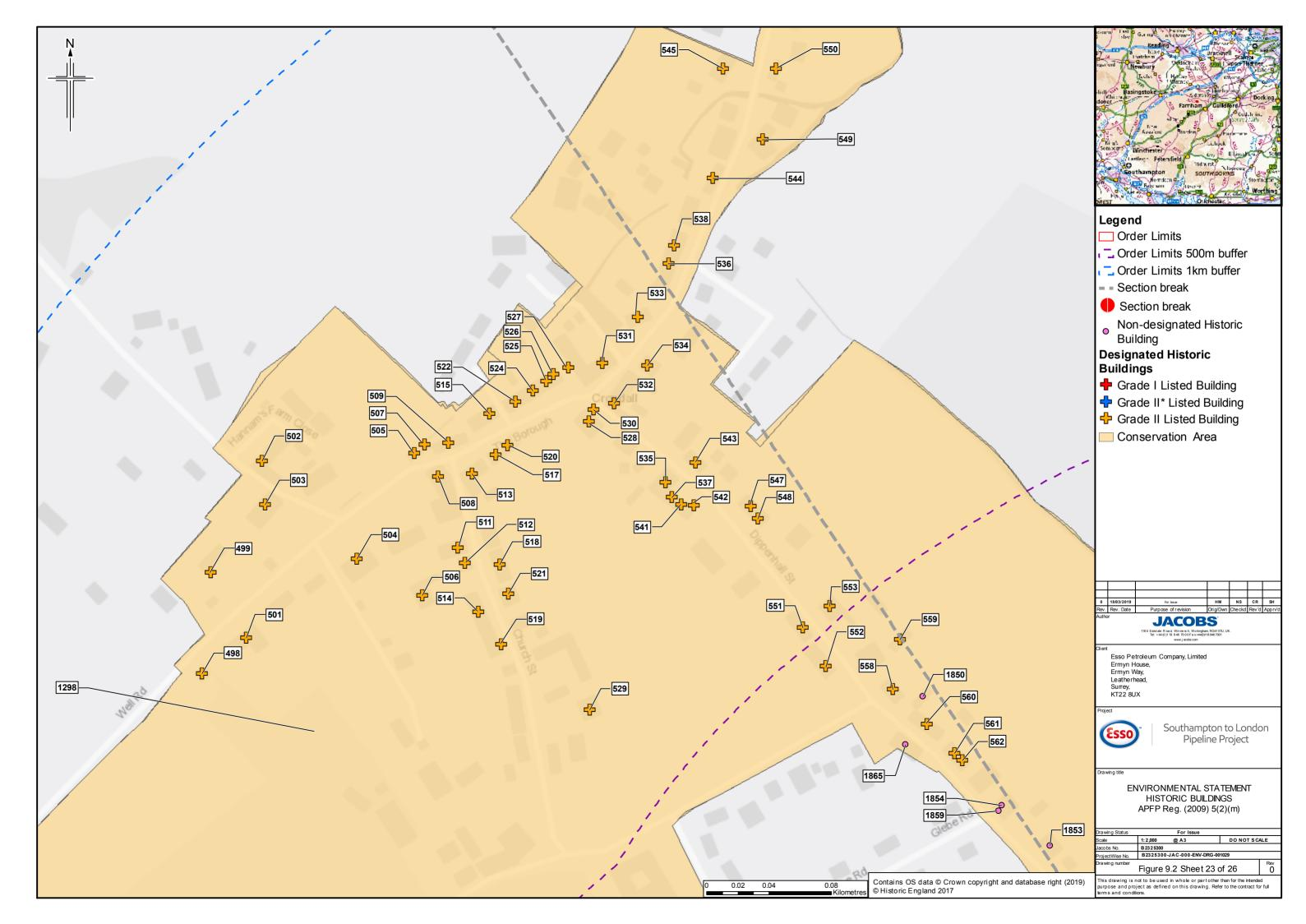


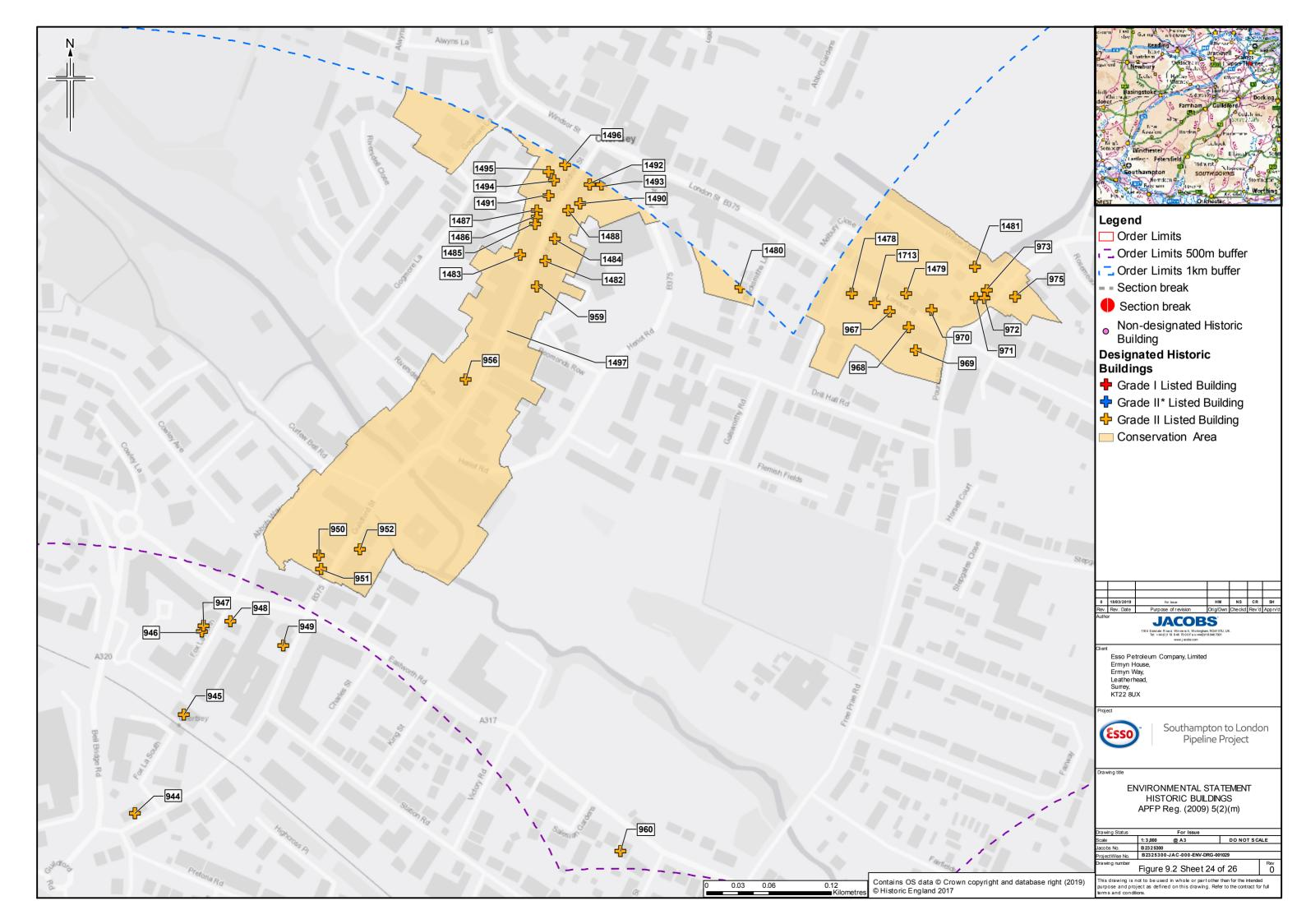




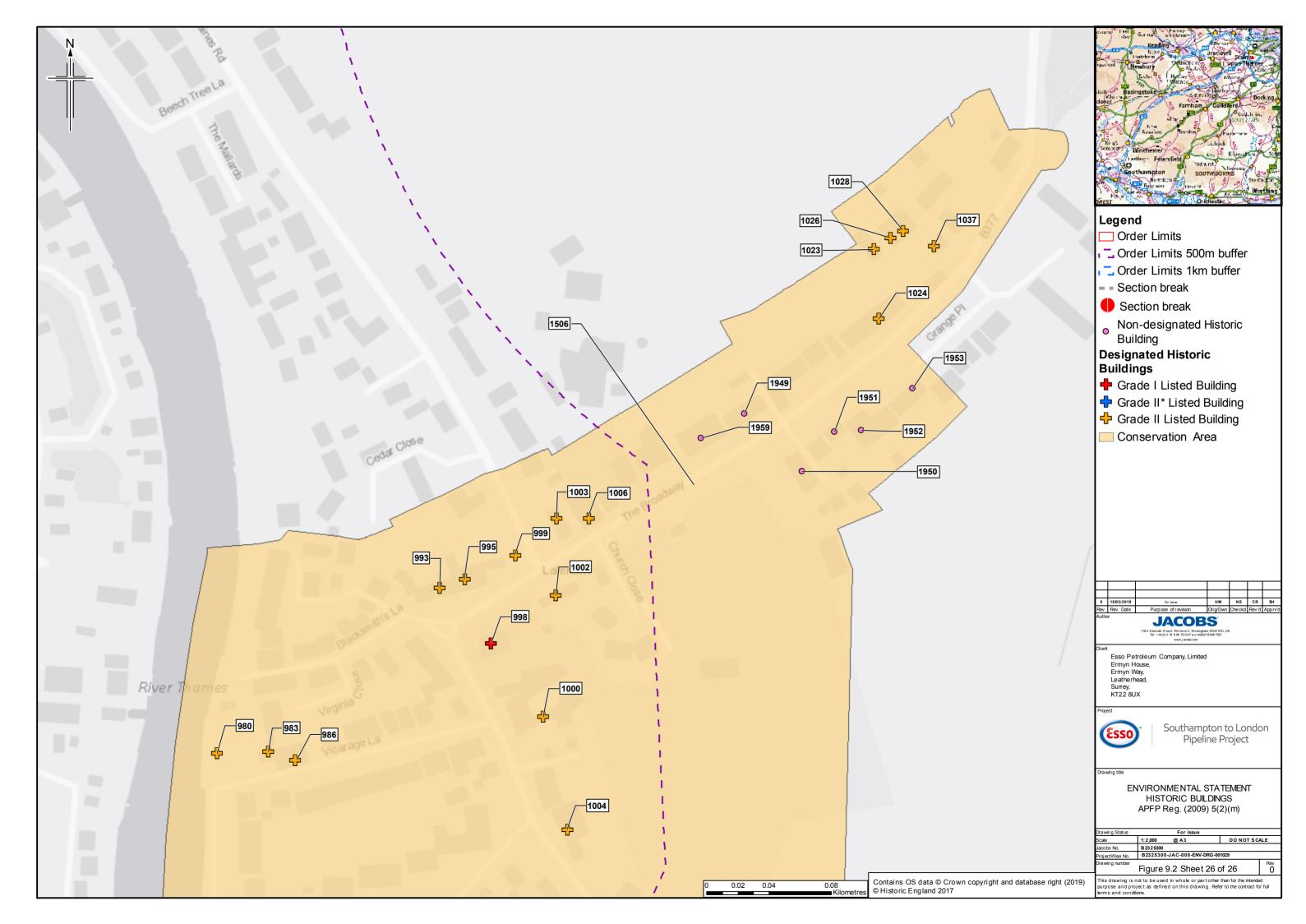


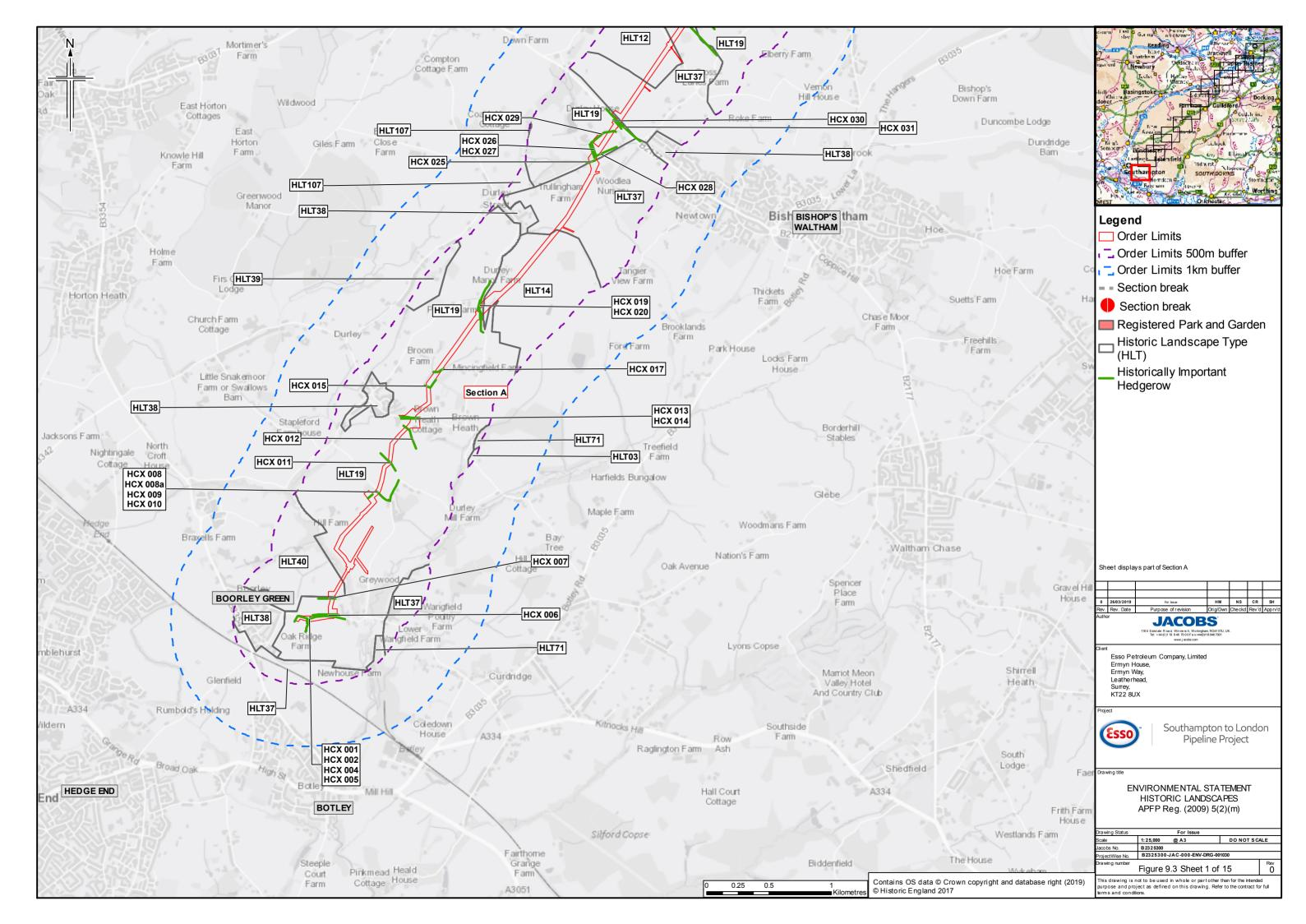


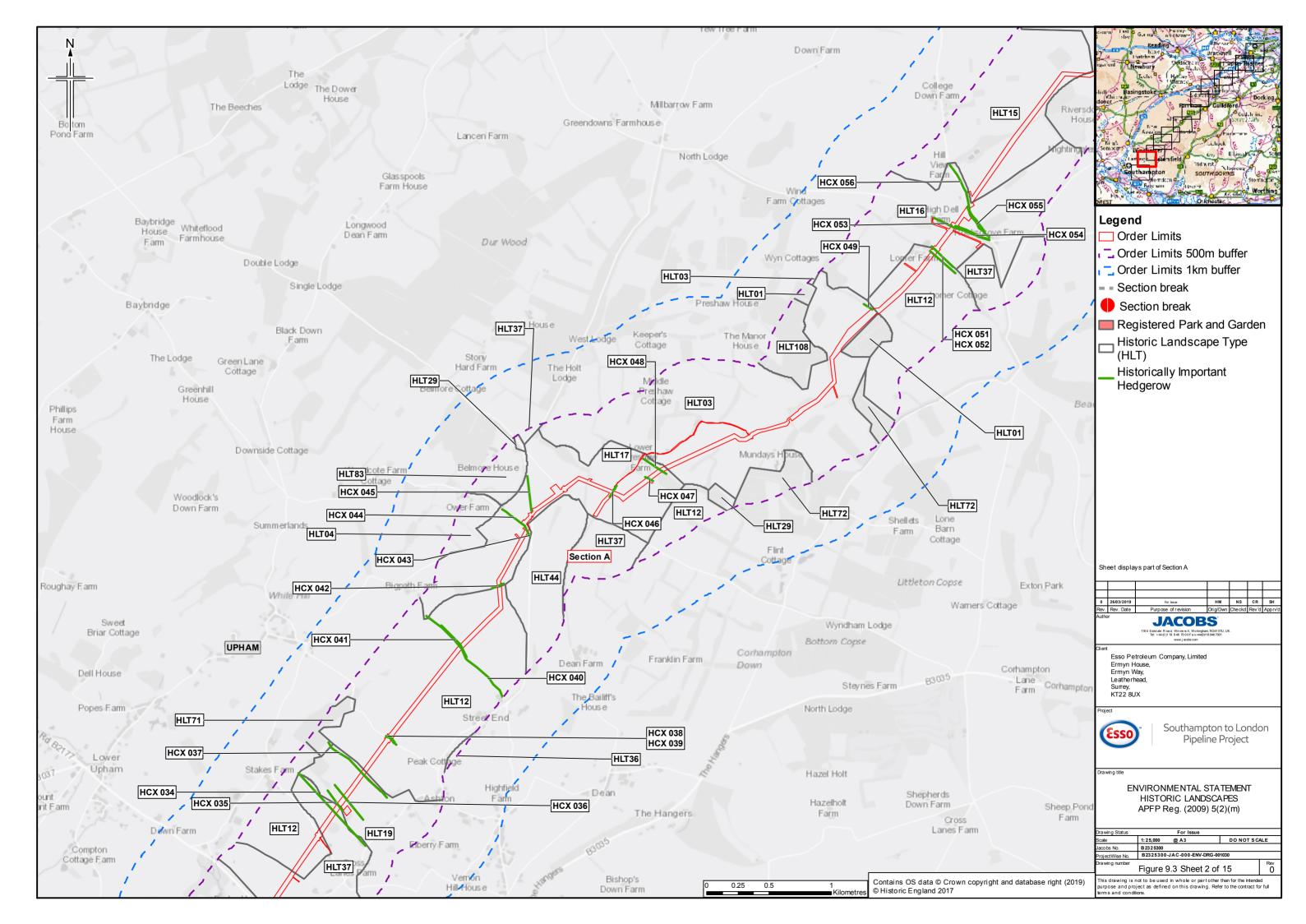


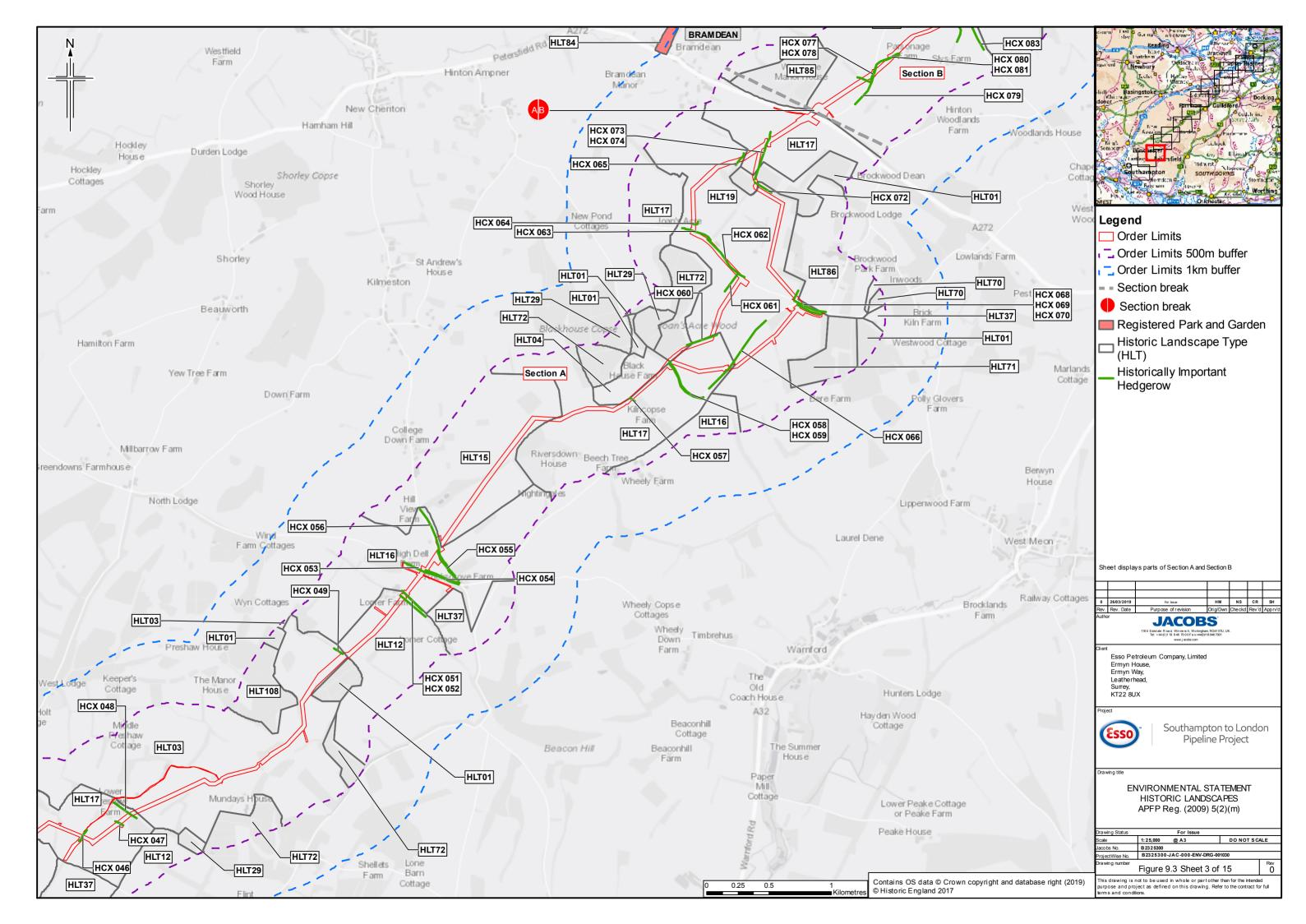


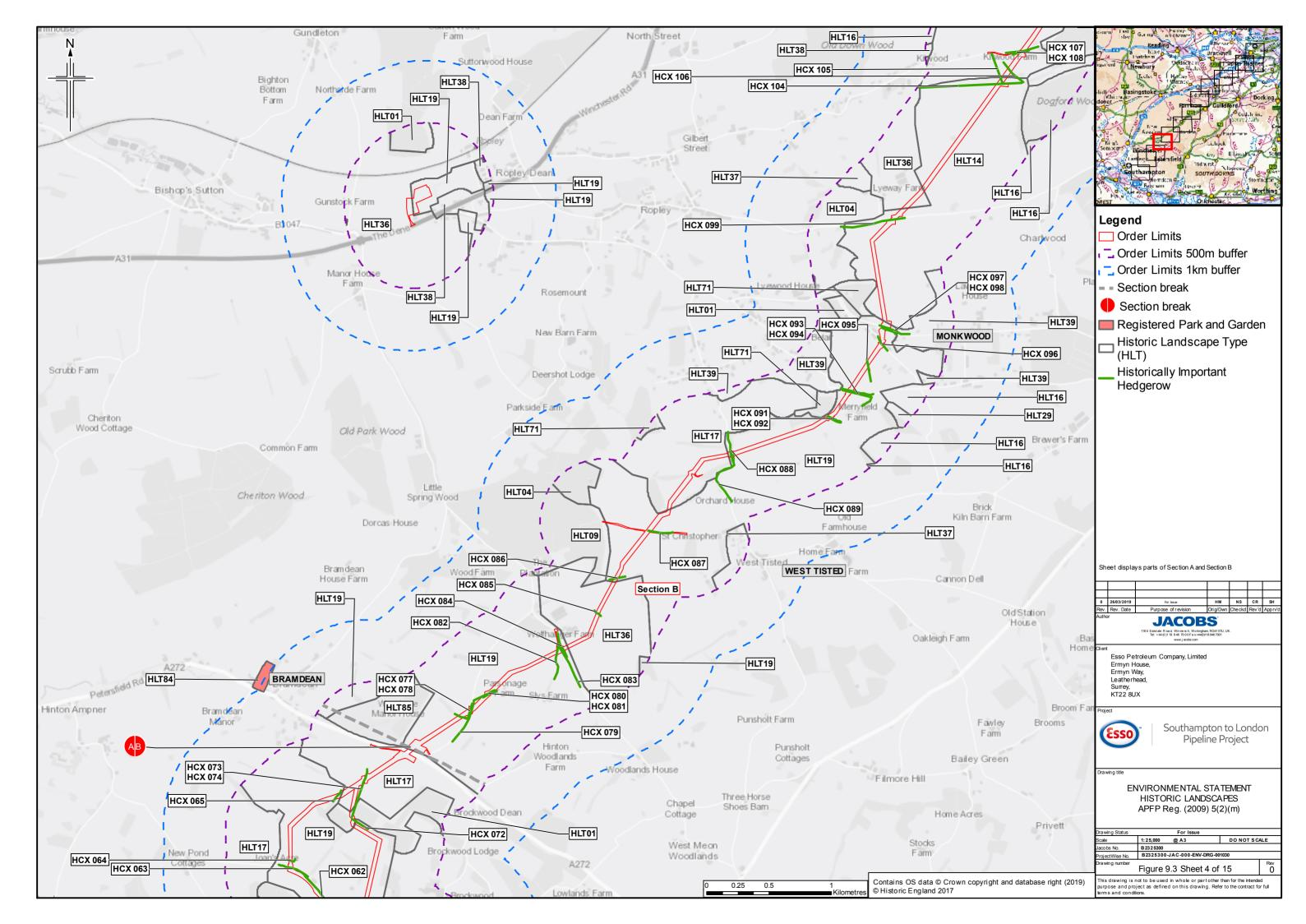


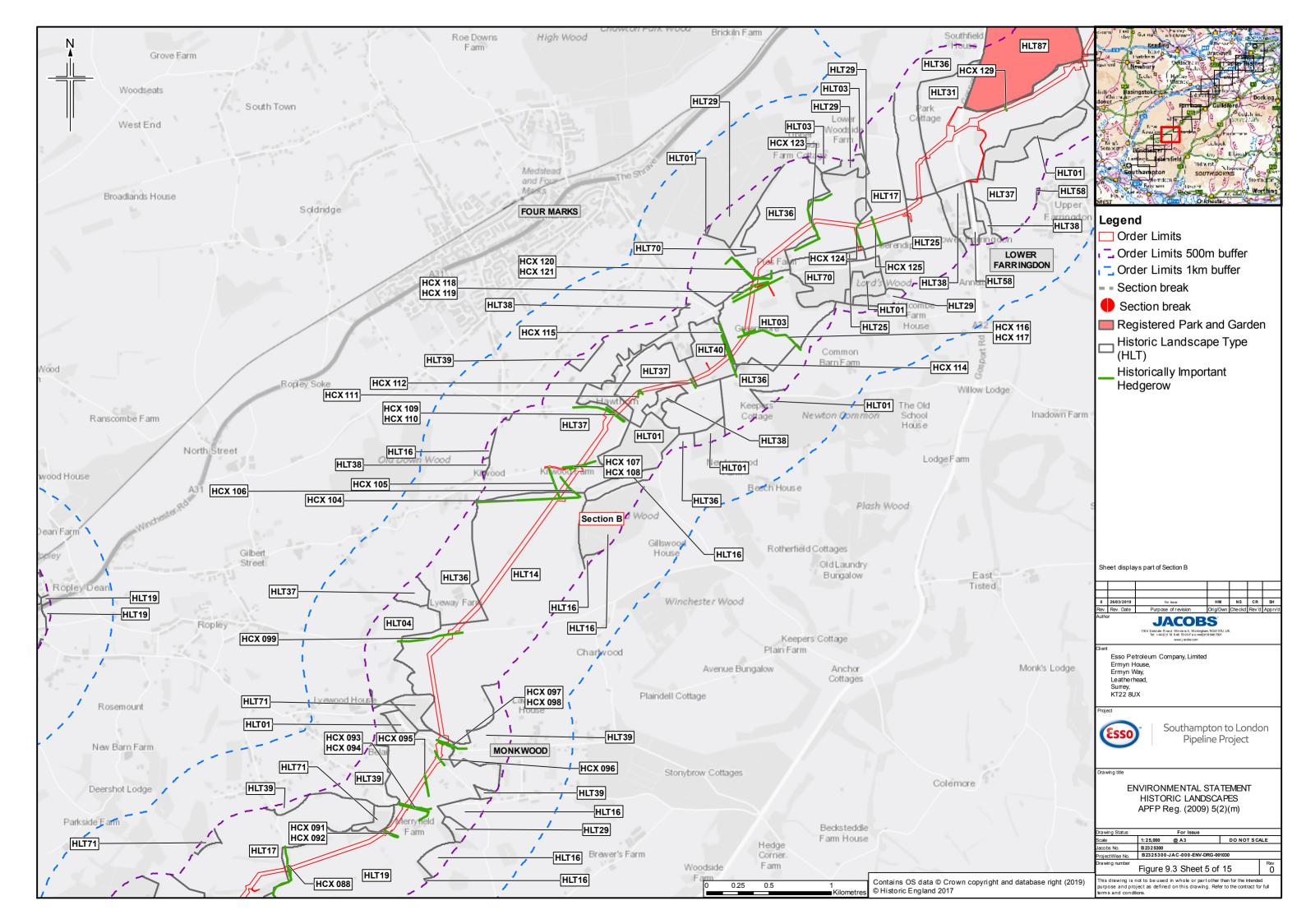


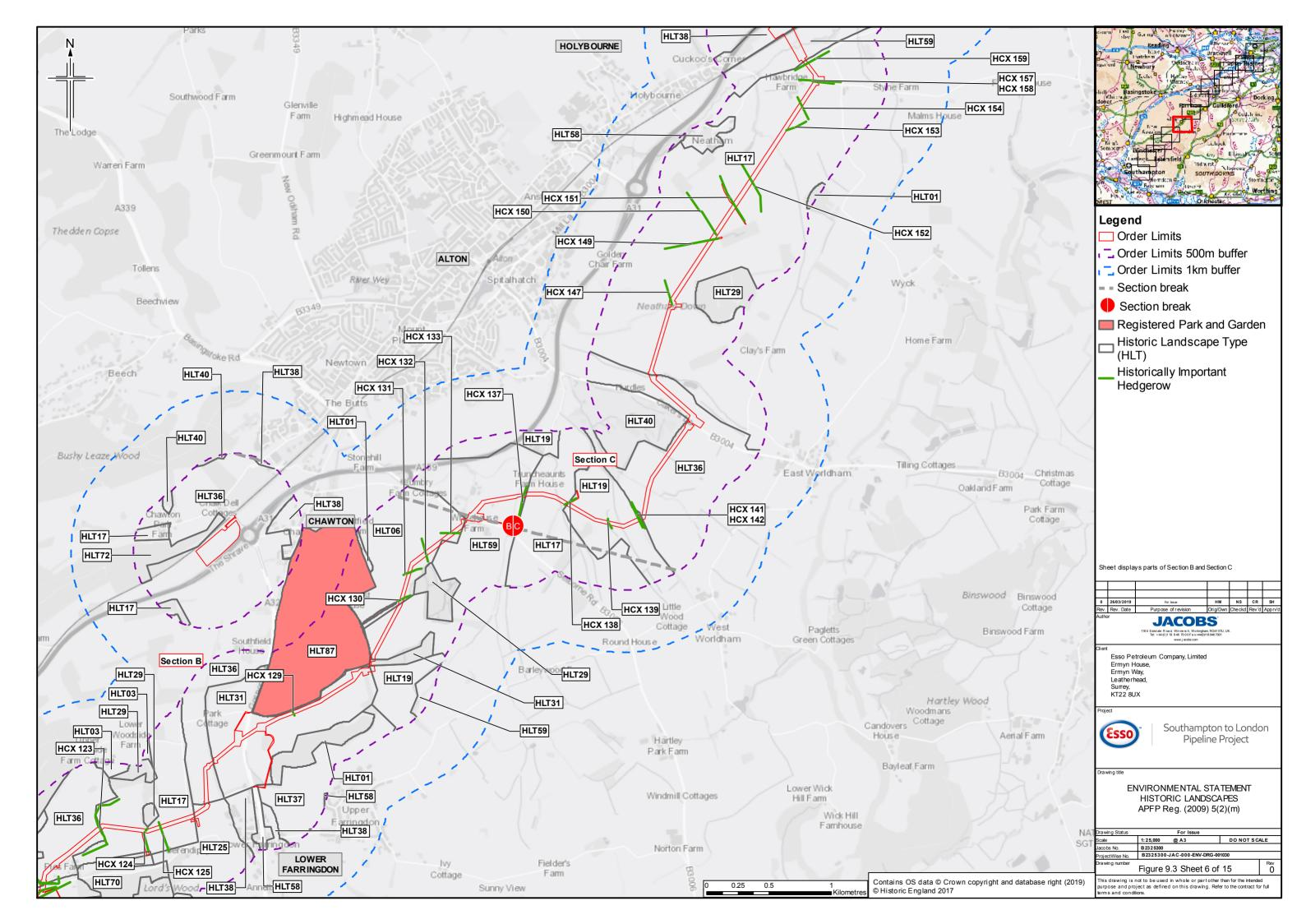


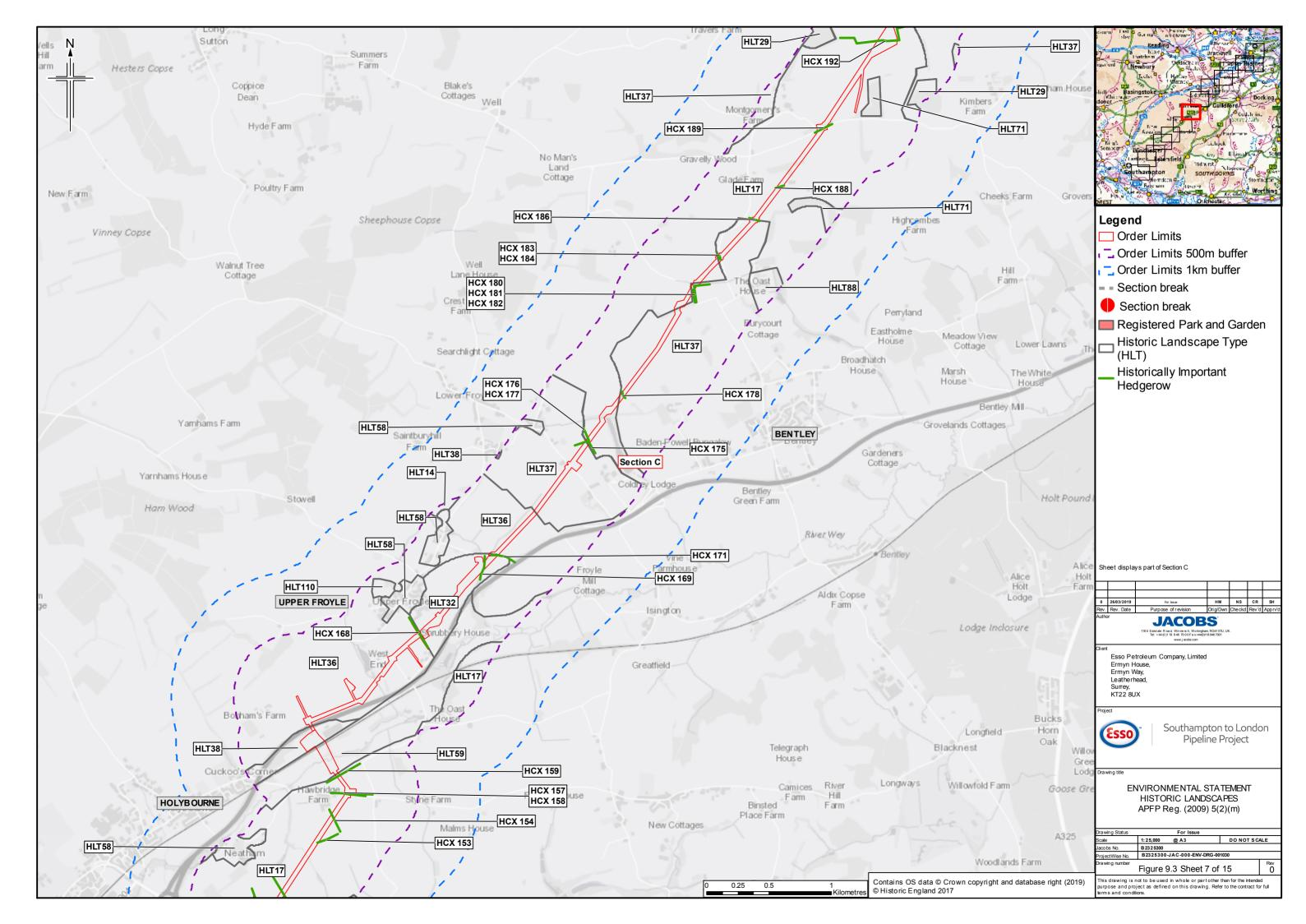


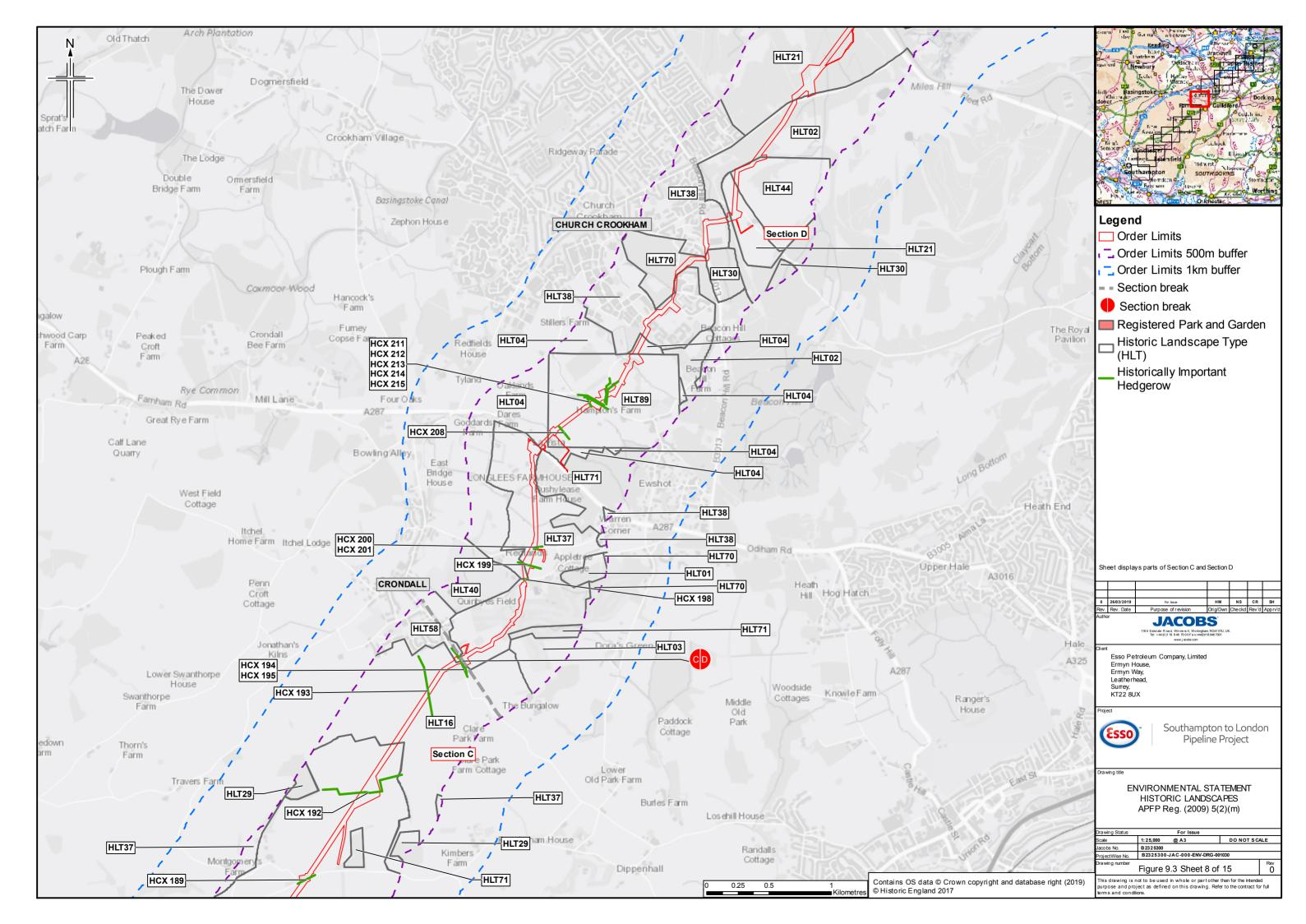


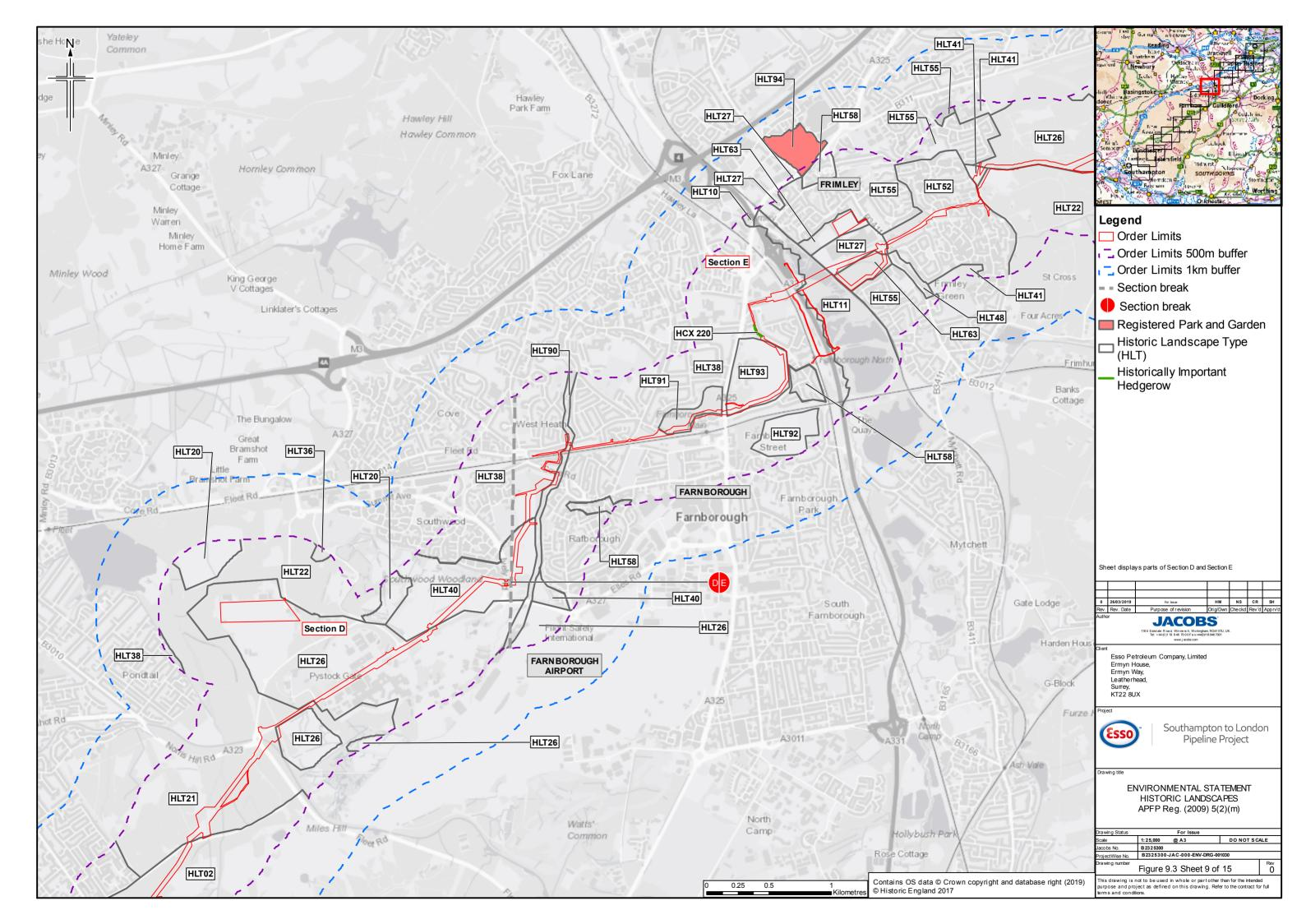


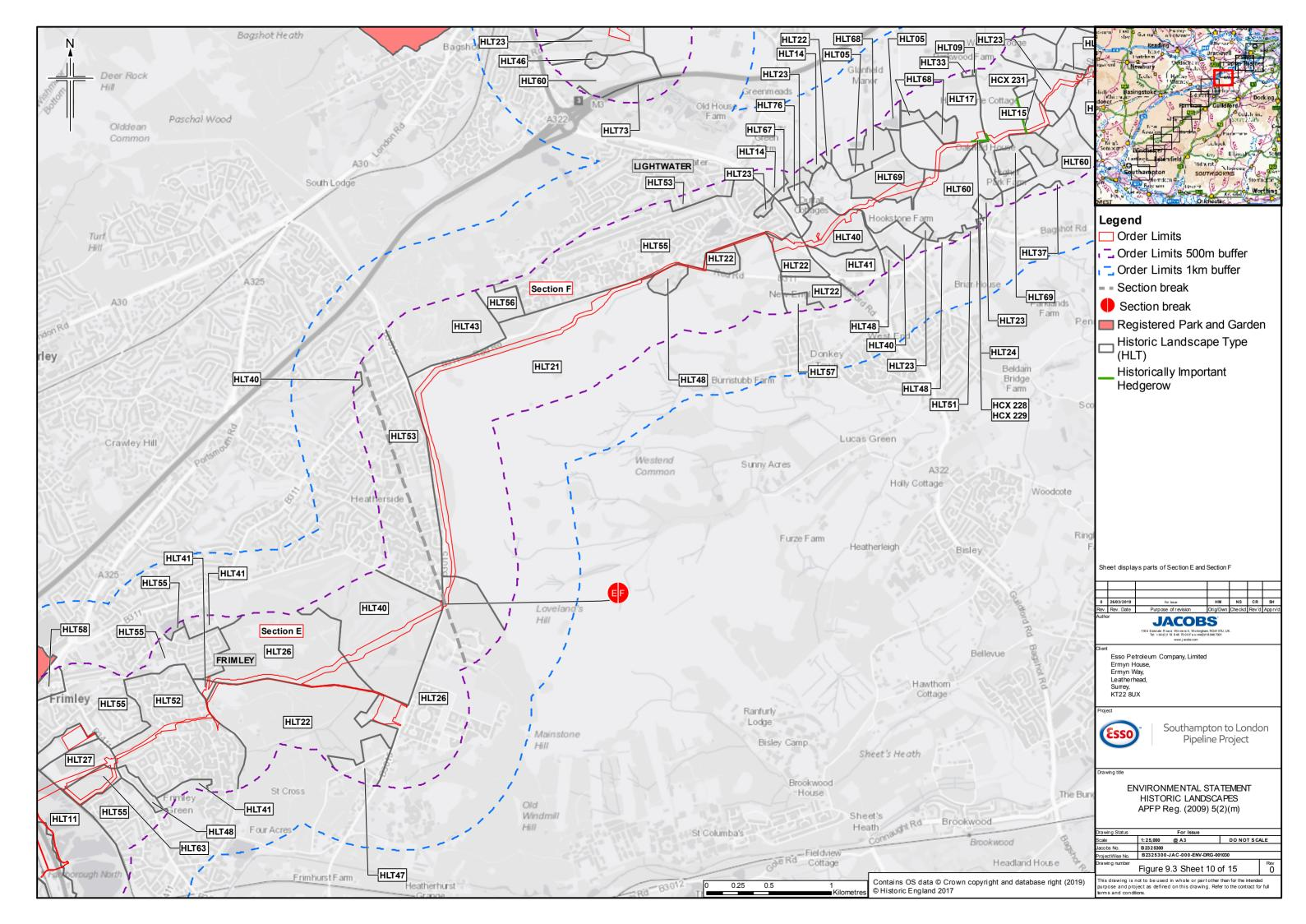


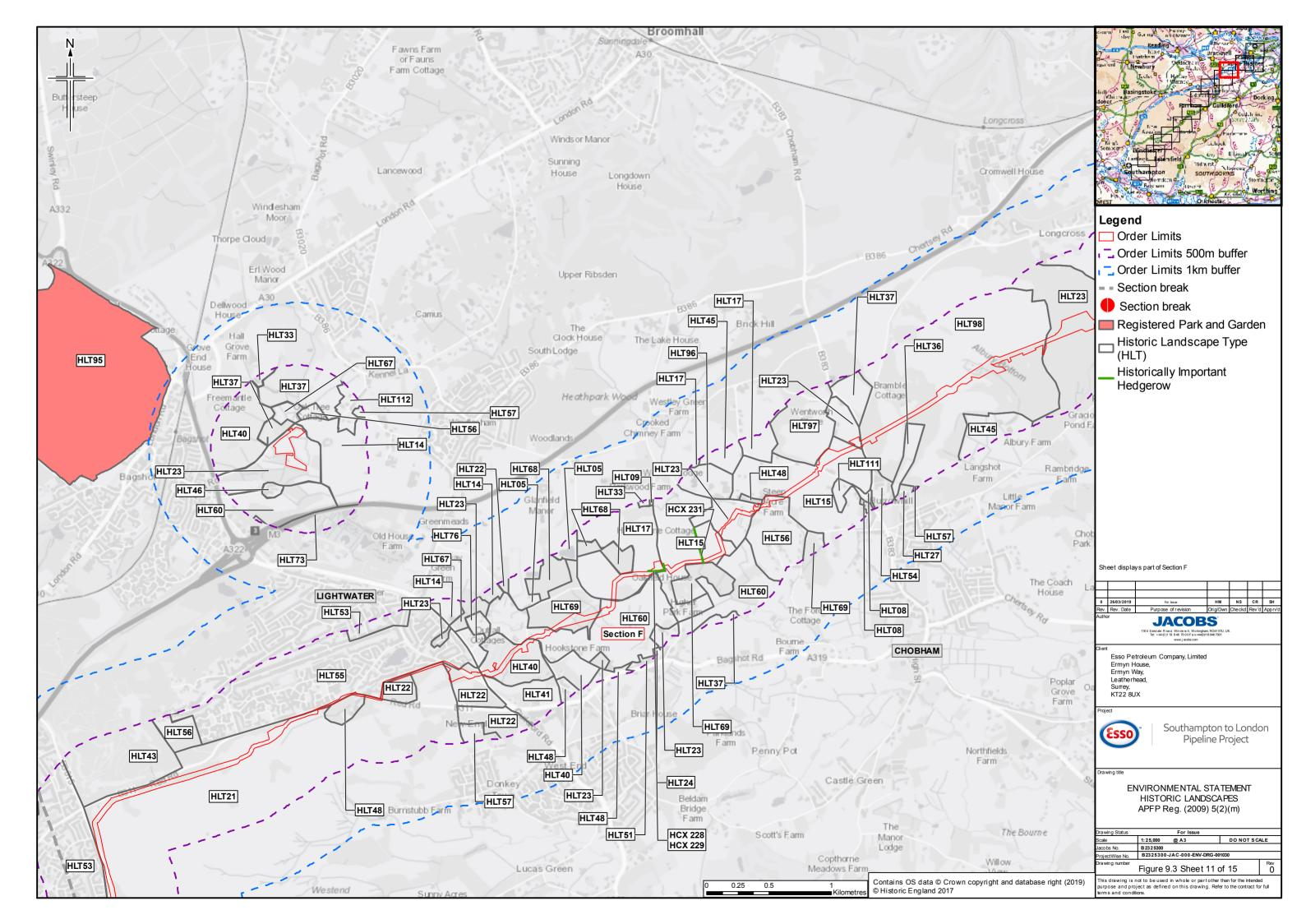


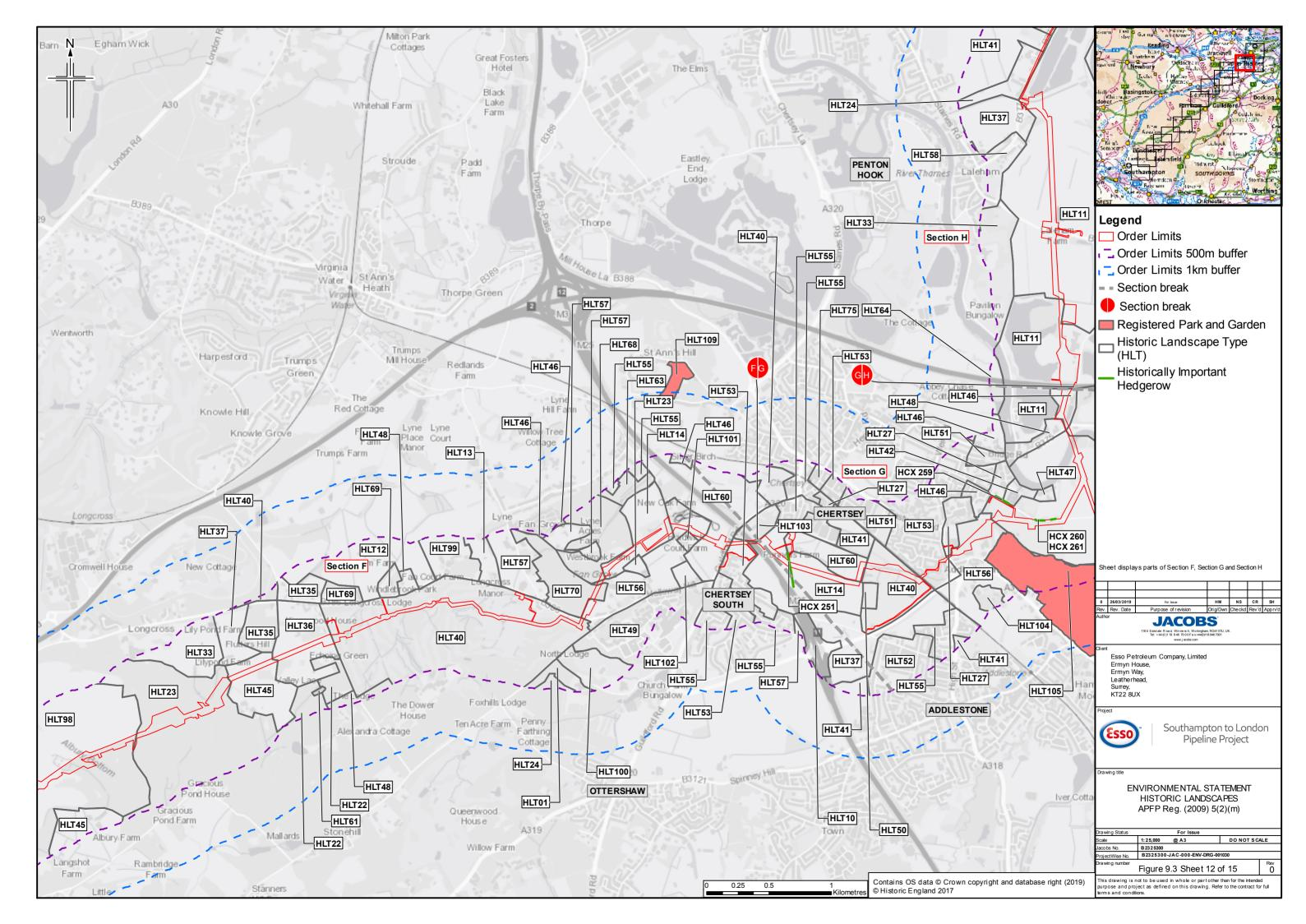


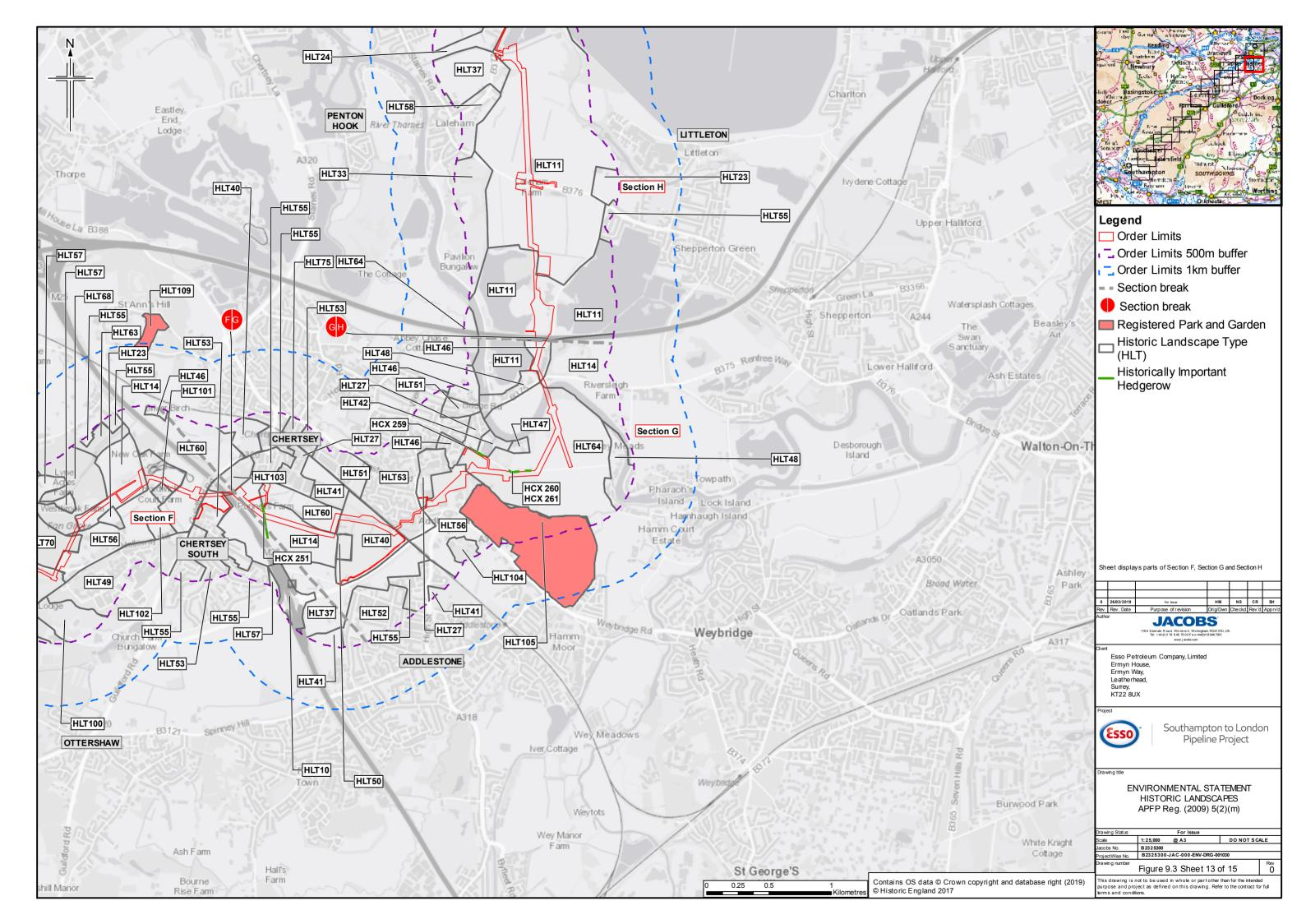


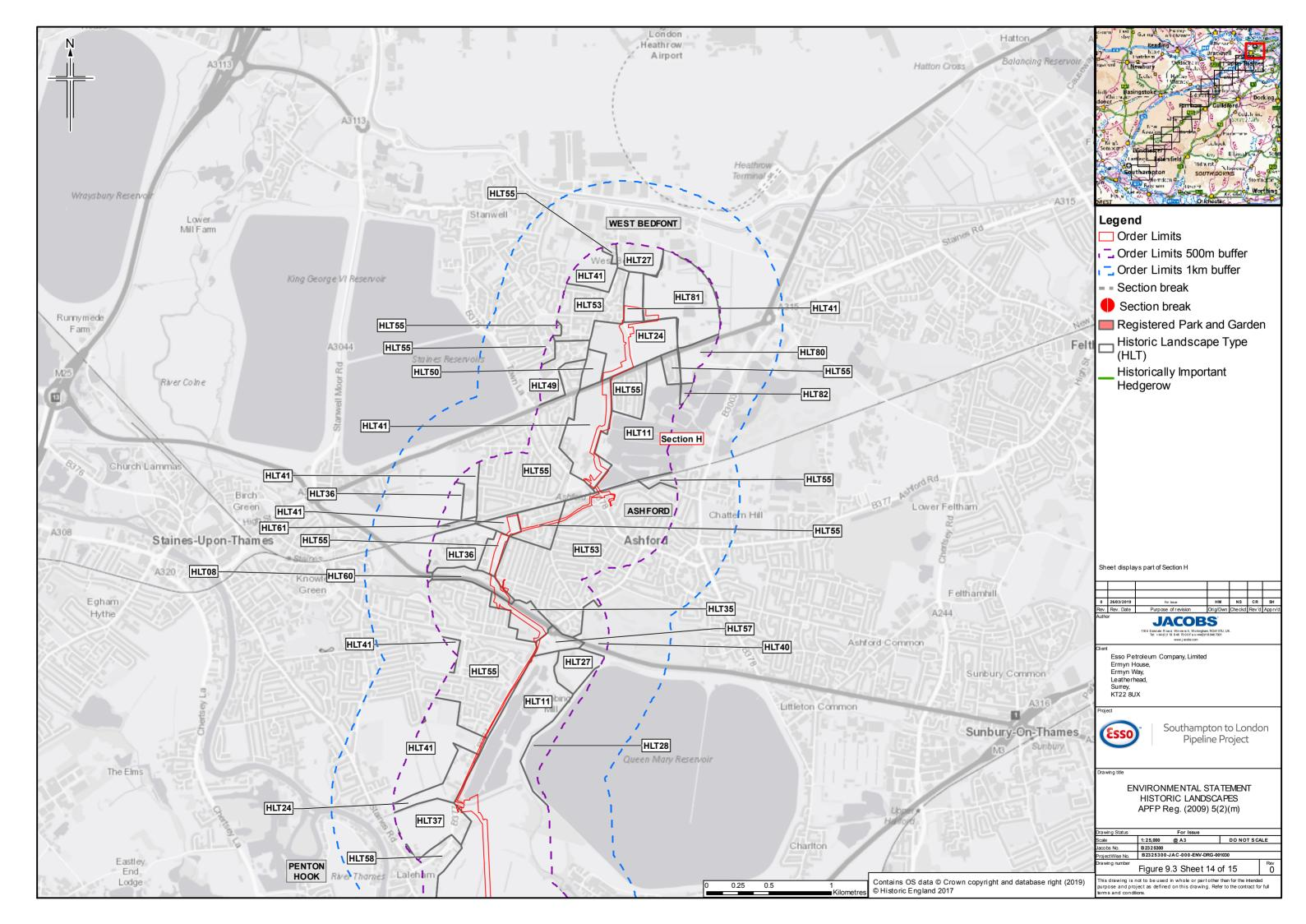












	Name
HLT01	19th Century Plantations (General)
HLT02	19th Century Wood Pasture
HLT03	Large Irregular Assarts With Wavy Or Mixed Boundaries
HLT04	Medium Irregular Assarts And Copses With Wavy Boundaries
HLT05	Regular Assarts With Straight Boundaries
HLT06	Small Irregular Assarts Intermixed With Woodland
HLT08	Other Commons And Greens
HLT09	Wooded Over Commons
HLT10	Motorway Junctions
HLT11	Active And Disused Gravel Workings
HLT12	Large Regular Fields With Straight Boundaries (Parliamentary Enclosure Type)
HLT13	Parkland Conversion To Arable
HLT14	'Prairie' Fields (Large Enclosures With Extensive Boundary Loss)
HLT15	Variable Size, Semi-Regular Fields With Straight Boundaries (Parliamentary Enclosure Type)
HLT16	Fields Predominantly Bounded By Tracks, Roads, Other Rights Of Way
HLT17	Regular Form With Wavy Boundaries (Late Medieval To 17th / 18th Century Enclosure)
HLT19	Small Rectilinear Fields With Wavy Boundaries
HLT20	Enclosed Heath And Scrub
HLT21	Unenclosed Heath And Scrub
HLT22	19th Century Heathland Plantations
HLT23	Nurseries With Glass Houses
HLT24	Nurseries Without Glass Houses
HLT25	Irregular Straight Boundaries
HLT26	20Th Century
HLT27	Industrial Complexes And Factories
HLT28	Reservoirs And Water Treatment
HLT29	Other Pre-1810 Woodland
HLT30	Pre 1810 Heathland / Enclosed Woodland
HLT31	19th Century And Later Parkland
HLT32	Treloars College
HLT33	19th Century And Later Parkland And Large Designed Gardens
HLT35	Smaller Designed Gardens
HLT36	Medium Regular Fields With Straight Boundaries (Parliamentary Type Enclosure)
HLT37	Small Regular Fields With Straight Boundaries (Parliamentary Type Enclosure)
HLT38	Post 1810 Settlement (General)
HLT39	Scattered Settlement With Paddocks (Post 1810 Extent)
HLT40	Golf Courses
HLT41	Major Sports Fields And Complexes
HLT42	Marinas
HLT43	Motor Racing Tracks & Vehicle Testing Areas
HLT44	Racecourses
HLT45	Studs And Horse Paddocks
HLT46	Caravan Sites
HLT47	Common Edge And Road Side Waste Post-1940
HLT48	Common Edge/Roadside Waste Settlement (Post-1811 & Pre-1940 Extent)
HLT49	Hospital Complexes (i.e. Not Within Settlements)
HLT50	Large Cemeteries (i.e. Not Adjacent To Churches)
HLT51	Post 1811 & Pre-1940 Settlement - Small Scale

	Name					
HLT52	Post-1811 & Pre-1940 Settlement - Large Scale Estates					
HLT53	Post-1811 & Pre-1940 Settlement - Medium Estates					
HLT54	Post-1940 Luxury Estates					
HLT55	Post-1940 Small To Medium Estates					
HLT56	Regular Settlement With Paddocks Post-1940					
HLT57	Scattered Settlement With Paddocks (Post-1811 & Pre-1940 Extent)					
HLT58	Village Or Hamlet (Pre-1811 Extent)					
HLT59	Miscellaneous Valley Bottom Paddocks And Pastures					
HLT60	Miscellaneous Valley Floor Fields And Pastures					
HLT61	Post-1811 Fishponds, Hatchery Complexes, 'Natural' Ponds And Lakes					
HLT63	Valley Floor Woodlands					
HLT64	Water Meadows Or Common Meadows					
HLT67	Alder Carr (Wet Woods Next To Rivers And Wetlands)					
HLT68	Assarted Pre-1811 Woodland					
HLT69	Regenerated Secondary Woodland On Farmland - Not Plantations					
HLT70	Replanted Assarted Pre-1811 Woodland					
HLT71	Assarted Pre 1810 Wood Pasture					
HLT72	Replanted Other Pre-1810 Woodland					
HLT73	Arboreta					
HLT75	Town Pre-1811 Extent					
HLT76	Sewage Works/Water Treatment					
HLT80	Business Centre					
HLT81	Open Countryside / Farmland					
HLT82	Public Open Space					
HLT83	Belmore House Park					
HLT84	Bramdean House					
HLT85	Woodcote Manor Park					
HLT86	Brockwood Park					
HLT87	Chawton House					
HLT88	Bury Court					
HLT89	Defense Area 34 Ewshot					
HLT90	Cove Brook Linear Park					
HLT91	Queen Elizabeth Park					
HLT92	St Michaels Abbey					
HLT93	Farnborough Hill School					
HLT94	Frimley Park					
HLT95	Bagshot Park					
HLT96	Westcroft Park, Chobham					
HLT97	Chobham Place					
HLT98	Chobham Common					
HLT99	Fan Court, Longcross Road, Chertsey					
HLT100	Botley Park, Homewood Park					
HLT101	Hardwick Court farm, Hardwick Lane, Lyne, Chertsey					
HLT102	Rutherwyke House					
HLT103	Sandgates, Guildford Road, Chertsey					
HLT104	Woburn Hill House, Woburn Hill, Addlestone, Chertsey					
HLT105	Woburn Farm					
HLT106	Clare Park					
HLT107	Wintershill Hall					
HLT108	Preshaw House					
HLT110	Froyle House					
HLT111	Manx Farm Parkland					
	Scattered settlement with paddocks pre-1811 extent					



Ī								
Ī	26/03/2019	For Issue	нм	NS	CR	SH		
	Rev. Date	Purpose of revision	Orig/Dwn	Checkd	Rev'd	Apprv'd		
10	or IACODC'							

JACOBS*
1180 Esidale Road, Winnersh, Wokingham, RG41 5TU, UK.
Tel: +44(0)118 946 7000 Fax:+44(0)118 946 7001
wwijacobs.com

Esso Petroleum Company, Limited Emyn House, Ermyn Way, Leatherhead, Surrey, KT22 8UX



Southampton to London Pipeline Project

ENVIRONMENTAL STATEMENT HISTORIC LANDSCAPES APFP Reg. (2009) 5(2)(m)

Drawing Status	For Issue			
Scale		DO NOT SCALE		
Jacobs No.	Jacobs No. B2325300			
ProjectWise No. B2325300-JAC-000-ENV-DRG-001030				
Drawing number	Figure 9.3 Sheet 15 of	of 15	Rev 0	

This drawing is not to be used in whole or part other than for the intended purpose and project as defined on this drawing. Refer to the contract for full terms and conditions.